# 29-31 MACMAHON STREET, HURSTVILLE URBAN DESIGN STUDY

### urban design study

This study has been prepared by Kennedy Associates Architects. The study addresses the urban design issues associated with the site located at:

### 29-31MacMahon Street, Hurstville

The subject site is located in the heart of the Hurstville Town Centre, Hurstville Strategic Centre and Hurstville Urban Renewal Corridor. For this study we have termed this the Hurstville Commercial Precinct, being the areas currently zoned B3 & B4

The subject site is within approximately 200m of Hurstville Railway Station and 100m of the Hurstville Bus Interchange. The site consists of three allotments, is generally rectangular in shape, with a frontage to MacMahon Street of 30.18 metres and an overall site area of approximately 1113 square metres.

MacMahon Street, which is located at approximately the highest point in Hurstville. is the primary civic street of Hurstville containing both the Hurstville Civic Centre and Hurstville Council Offices as well as a function centre, museum & 2 churches (including one on the subject site).

Several of the buildings in MacMahon Street are heritage items of local heritage significance. The street also contains a substantial carpark and several late 20thC buildings

The subject site is currently occupied by the Hurstville Church of Christ, who are seeking to redevelop the site to contain both new church facilities and a residential flat building.

A planning proposal has been submitted seeking to obtain permission for the redevelopment of the site. The Planning Proposal seeks to increase the permissible height on the subject site from the currently zoned 40m to 55m.

The NSW Department of Planning and Environment have provided a PRE - GATEWAY REVIEW dated February 2016 (Ref. No: PGR 2015\_HURST\_001\_00 ).

It says, in part:

SUMMARY OF THE PROPOSAL

"The client is seeking a site specific LEP amendment to permit a maximum building height of 55m and base FSR of 6:1 (plus a bonus of 1:1 for ground floor community facility use) at 29 – 31 MacMahon St, Hurstville. Council did not support the Planning Proposal request. The client lodged a Pre-Gateway Review request with the Dept. They advised that the proposal does have some strategic merit, and should proceed to the JRPP.

The subject site was zoned 3(b) City Centre Business Zone under Hurstville LEP 1994 when the planning proposal was originally submitted to Council. The site is located within the area subject to the draft Hurstville City Centre LEP 2014, which was notified in July 2015 as an amendment to Hurstville LEP 2012. The City Centre LEP was notified after Council refused the planning proposal and after the applicant submitted a request to the Department for a Pre-Gateway Review. The site is now zoned 84 Mixed Use under Hurstville LEP 2012.

The current zoning permits the development of residential flat buildings with consent, therefore the proposal does not seek a change in zoning. The proposal seeks to change the maximum permissible building height for the site from 40 metres to 55 metres (see Figure 3) and change the maximum floor space ratio from 4.5:1 to 6:1 (see Figure 4). The proposal also seeks to apply a site specific bonus floor space ratio of 1:1 for development involving a community facility.

The proposal will facilitate a 17 storey mixed use development with a gross floor area of 7,789m2 containing:

- a place of public worship and community facilities on the ground and first floor with a total floor area of 1,200m2:
- 70 residential apartments across 14 floors;.
  - 115 car parking spaces at basement level; and. a plant room on the roof level (17th floor).

The site is surrounded by a mixture of low to high density mixed use buildings, residential flat buildings, low density housing, shops and community facilities. The site is within close proximity to the Hurstville Railway Station and Bus interchange (north of the site), as well as the Hurstville Westfield Shopping Centre (east of the site).

The site is in the Hurstville Local Government Area (LGA). A Plan for Growing Sydney identifies the site within the Hurstville Strategic Centre and in the Urban Renewal Corridor where additional housing will be delivered.

The Department is concerned, based on the evidence provided with the planning proposal, that the proposal may have an undesirable impact on the character of the area and that there is no compelling reason to amend the controls to the extent proposed.

However, the Department recognises the proposal has some strategic merit and would provide additional housing to support the Hurstville Strategic Centre and Urban Renewal Corridor identified in A Plan for Growing Sydney, and recommends it proceed to the Sydney East Joint Regional Planning Panel for independent review.

### CONCLUSION

It is recommended the proposal be referred to the Sydney East Joint Regional Planning Panel (Panel) for independent review. The planning proposal demonstrates some strategic and site-specific merit and is generally consistent with the current metropolitan, regional and local planning framework. The planning proposal would provide additional housing in support of the Hurstville Strategic Centre and Urban Renewal Corridor along the railway line, as identified in A Plan for Growing Sydney.

The proposal would facilitate a development type that is consistent with the existing built form of the surrounding area and would seek to reinstate the community and church uses. It is also noted there are a number of examples where the existing 'as-built' heights of neighbouring buildings exceed the current height controls. The Department is not however convinced that adequate urban design and development feasibility evidence has been provided to support an increase over the current planning controls for the site.

While the Department supports the retention of community and church uses on the ground and first floors of the proposed development, the bonus FSR mechanism is not supported. The height and floor space ratio controls should be based on sound urban design analysis."

The applicant has accepted the comments by the department that, "The Department is not however convinced that adequate urban design and development feasibility evidence has been provided to support an increase over the current planning controls for the site."

The applicant has engaged Kennedy Associates to undertake the urban design analysis required to fully determine the site's development potential.

# INTRODUCTION

urban design study

# 29-31 Macmahon Street, HURSTVILLE

## **DRAWING SCHEDULE**

001 002	INTRODUCTION INFORMATION
100	PART 1
101	LOCALITY
102	WIDER CONTEXT
103	LEP BUILDING HEIGHTS
104	WIDER CONTEXT - BUILDING HEIGHTS
105	URBAN DEVELOPMENT STRATEGY
106	WIDER CONTEXT - TOWN CENTRE
107	LOCAL CONTEXT - HEIGHT OF BUILDING
108	IMMEDIATE CONTEXT
109	ORIGINAL SCHEME - FOOTPRINT
110	ORIGINAL SCHEME - MASSING STUDIES BASED ON CURRENT PROPOSAL
111	ORIGINAL SCHEME - FSR ANALYSIS - AS PER PLANNING PROPOSAL
112	ORIGINAL SCHEME - YIELD ANALYSIS - AS PER PLANNING PROPOSAL
113	ORIGINAL SCHEME - SOLAR ANALYSIS
114	ORIGINAL SCHEME - ADG ANALYSIS - LEVELS 2-6
115	ORIGINAL SCHEME - ADG ANALYSIS - LEVELS 7-10
116	ORIGINAL SCHEME - ADG ANALYSIS - LEVELS 11-15
200	PART 2
201	HERITAGE INTERFACE
202	NEIGHBOURING SETBACKS / BUILDING SEPARATION
203	ADG COMPLIANCE - BUILDING SEPARATION
204	ADG COMPLIANCE - PROPOSED
205	BUILDING SEPARATION SUMMARY
206	BUILDING TYPE OPTIONS
207	BUILDING TYPE OPTIONS - COMPARISON
208	OPT A - LAYOUT SUMMARY
209	OPT A - FSR / HEIGHT STUDIES A
210	OPT A - FSR / HEIGHT STUDIES B
211	OPT B - LAYOUT SUMMARY
212	OPT B - FSR / HEIGHT STUDIES A
213	OPT B - FSR / HEIGHT STUDIES B
214	SHADOW ANALYSIS - UNDEVELOPED SITE
215	SHADOW ANALYSIS - FORMER DCP ENVELOPE
216	SHADOW ANALYSIS - MASSING OPT A.4
217	SHADOW ANALYSIS - MASSING OPT B.4
218	SHADOW ANALYSIS - SUMMARY
219	No.33 MACMAHON STREET - FSR ANALYSIS
220	DEVELOPMENT HEIGHT ANALYSIS
221	HEIGHT CONTEXT A
222	HEIGHT CONTEXT B

# This study is in Two Parts

### Part One

Part One of this study presents, by means of a series of diagrams, analysis

- the existing urban context
- the built character of that context in terms of building scale & height
- the relationship of MacMahon Street & the subject site to the overall context
- the potential future direction within Hurstville Town Centre and Hurstville Commercial Precinct based on existing development with regard to building height
- the development issues and opportunities with regards to the subject site

The diagrams and comments provided within them show a number of identifiable patterns and factors that can be used to help determine what the appropriate future direction and character of Hurstville is likely to be.

### Key among these are:

- the location of Hurstville Town Centre as a 'high point' in its district
- the significance of Hurstville as both historically and currently as an urban centre
- the linear nature of the Hurstville Commercial Precinct
- the location of MacMahon Street and the subject site in the centre of the Hurstville Commercial Precinct
- the substantial increase in development over recent times within the Hurstville Commercial Precinct
- a lack of clarity within the development of Hurstville Commercial Precinct with respect to building heights
- the existence of a number of buildings within Hurstville Commercial Precinct of between 50 and 60m in height
- the existence of a at least one approved 65m high building
- the likelihood of several more buildings of a similar scale being constructed in Hurstville Commercial Precinct

The study also identifies that there are several potential future strategic directions that could be taken with regard to the overall height and density of Hurstville Commercial Precinct and in particular the 'town centre' within that precinct, being the area centred on MacMahon Street.

## Further, the study identifies that:

- the current height regime appears to place primary emphasis on the two gateway sites
- the current heights permissible within the town centre appear to be below those of the gateway sites

With respect to the subject site the study identifies that:

- there are several factors to be addressed when looking at the development potential of the site
- these factors result in several different potential building forms /
- that key to those factors are:
- the overall height and 'type' of building to be provided
- the impacts that development will have on the adjoining heritage building, the streetscape of MacMahon Street and the adjoining residential developments

### Part Two

Part Two of this study addresses specific development issues relating to the

The study looks at the site with respect to the following criteria:

- Height
- compliance with the recommendations of the NSW Apartment Design Guide (ADG) with respect to building separation and solar impacts on the immediately adjacent residential developments at:
  - 23-27 MacMahon Street
    - (The MacMahon Plaza Development)
  - 2 Barratt Street & 18-22 Woodville Street (The Hua Cheng Development)
- the development potential of the adjoining site at No 33 MacMahon Street, located on the corner of MacMahon and Barratt Streets
- the urban fit and impacts of the building massing previously proposed in the Hurstville DCP for the subject site (noting that that massing was removed from the most recent version of the DCP)
- the impacts of a building of up to 65m in height on the urban townscape of Hurstville

### This study assumes:

- a 6m wide setback to the adjoining heritage item (fire station) reflecting a similar separation on the opposite side of the building
- basement carparking
- two floors of community use (church)
- boundary to boundary development at ground level
  - a first floor podium level to match that on adjoining developments
- ADG compliant residential development above

# This study identifies that:

- the key issue with respect to ADG compliance is the building separation between the proposed development and the existing building at no 23-27 MacMahon Street
- a building separation from the main building line of 23-27 MacMahon Street of 18m above first floor level will provide sufficient space between the two buildings to not only maintain amenity to that building but also enable ongoing sunlight penetration to the recently completed residential development behind the subject site at No 18-22 Woodville Street
- concentrating the building massing in the southern portion of the subject site will deliver the highest level of amenity to both the site itself and adjoining properties
- a building with a limited street frontage/width but taller overall height (taller/thinner) is best suited to the site
- buildings with an FSR or up to 6.5: 1 and a height of up to 60 m can be comfortably accommodated on the site
- the existing East and West Gateway sites establish a base tower height of 60m - 65m

# **Obstacle Limitation Surface (OLS)**

The Obstacle Limitation Surface (OLS) defines the airspace surrounding an airport that must be protected from obstacles so aircraft flying in good weather during the initial and final stages of flight, or in the vicinity of the airport, can do so safely.

Our understanding is that with respect to Hurstville Town Centre the relevant OLS is 65m above the ground level. This height can be exceeded but only through a complex approval process.

Accordingly, it can be argued that in urban design terms the OLS becomes the default benchmark maximum building height for the Town Centre

This is evidenced in the current and recent approvals of buildings up to but not exceeding 65m in height.

### **Council Site**

The area of land bounded by MacMahon Street and Queens Road, being the land primarily owned and occupied by Hurstville Council, is currently listed as a deferred matter.

This site, the largest portion of land available for redevelopment in the Town Centre, is located at the heart of the Town Centre and is located at the highest point in Hurstville, making it a key site within the town centre.

Prior to the most recent version of the DCP being released the land included proposals for both a public park facing Barratt Street and a building of at least 55m in height at the opposite end facing Park Road. It has to be assumed that the deferral of the height controls on this site is a function of an anticipation that a study such as this one might propose a greater uplift in height for at least a portion of the site than the previously proposed 55m.

Given the analysis undertaken in this study and the fact that Hurstville Town Centre already accommodates buildings of up to 60 – 65m in height, any urban design strategy based on having the town centre equal to, if not more significant than, the edge 'Gateway' locations would have to assume that building heights of 60m - 65m, equal to that of the gateway sites, will be proposed for this site.

Moreover, in both strategic and environmental terms (overshadowing, noise etc) the most logical location for that height will be in a series of tower buildings fronting MacMahon Street.

On this basis a development on the subject site of 60 to 65m would form part of a broader and urban strategy about the Town Centre as a whole.

### Conclusion

Based on the above, this study has identified and demonstrated that:

- Hurstville has an identifiable development pattern based on the East and West Gateway locations & the Town Centre
- Hurstville Commercial Precinct and Hurstville Town Centre already contain a significant range of development
- this range includes both the type and scale of development and buildings of up to 60m in height
- Hurstville Town Centre is the location most appropriate for a continuing intensification of urban form within the Precinct
- Hurstville Town Centre is the location most likely to continue to experience an increase in height
- this height is likely to be up to 65m
- the height of the future development on the council owned civic centre site opposite the subject site is likely to be up to 65m
- the subject site is located at the core of Hurstville Town Centre
- the subject site is well placed to accommodate redevelopment that would be of 'strategic and site-specific merit'
- the subject site is well placed to accommodate an uplift in height of some form above that currently permitted
- given the existing and anticipated context, a building height on the subject site of 60m to 65m has the capacity to fit within the existing and anticipated urban context of MacMahon Street

### Recommendations

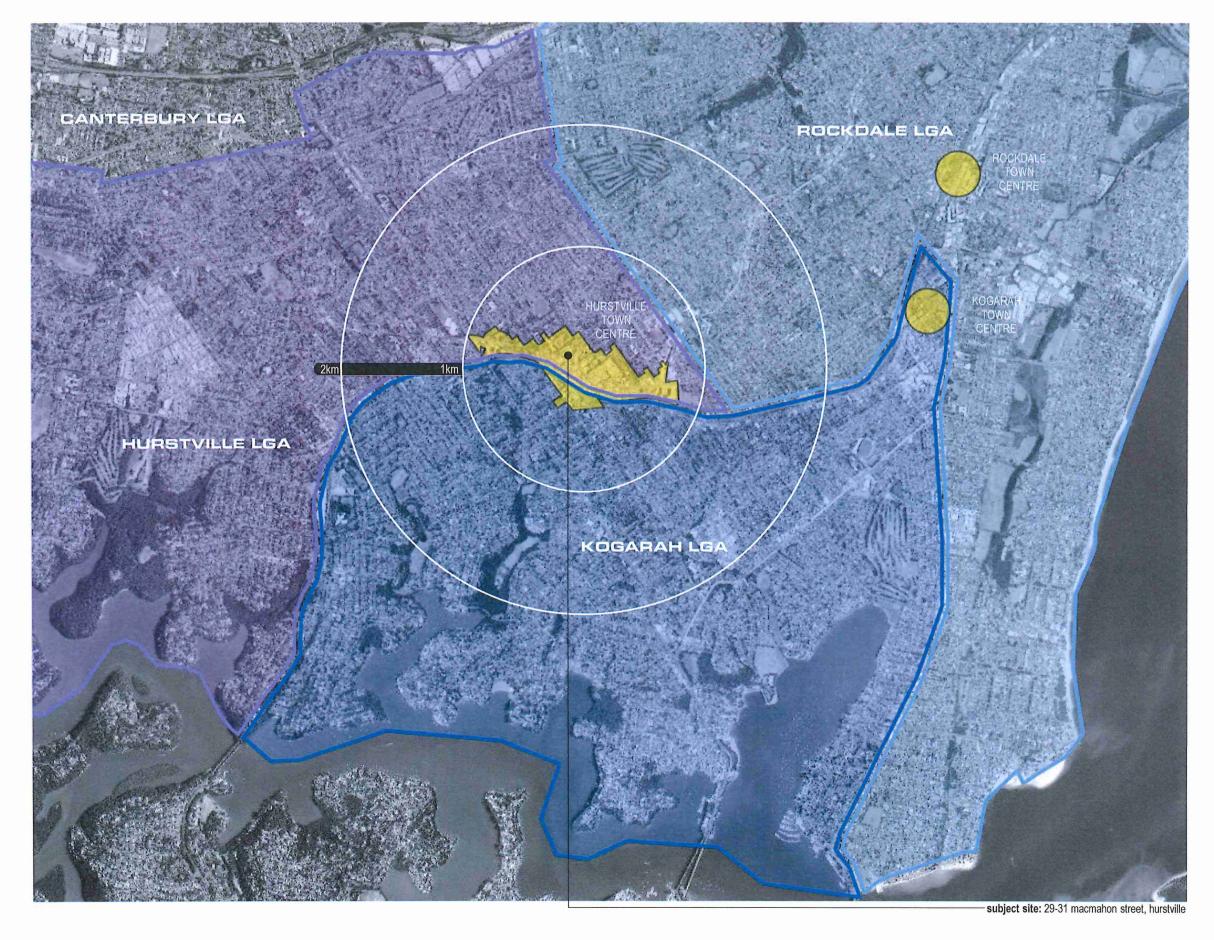
That the subject site be rezoned to permit:

- · a mixed use development with an:
- overall height of up to 60m to the FCL of the top floor
- overall height of up to 65m to the top of the lift tower and roof
- maximum building height of AHD RL 135 to the top of the lift tower and roof structures
- FSR of up to 6.5:1
- · minimum building separation to adjoining developments as follows:
- · 23 27 MacMahon Street
  - 6m to a depth of 12m from MacMahon Street along the common boundary with 23 - 27 MacMahon Street adjacent the heritage item at ground level
  - zero setback elsewhere at ground level
  - 6m along the common boundary with 23 27 MacMahon Street between MacMahon Street and the point perpendicular to the north west corner of the residential component of the existing building at 23 - 27 MacMahon Street above ground level
  - 16m along the common boundary with 23 27 MacMahon Street at any point facing the the residential component of the existing building at 23 - 27 MacMahon Street above ground level
- · 18-22 Woodville Street
  - zero setback at ground level
  - 6m to the common boundary with 18-22 Woodville Street at all levels above ground floor
- · 33 MacMahon Street
  - zero setback at all levels

INFORMATION

# PART 1

urban design study



# COMMENT

# HURSTVILLE TOWN CENTRE

- · major transport hub on railway line
- adjacent kogarah LGA
- at high point / ridge above georges river
- stand alone town centre not part of urban corridor

1:30,000 @ A3

MAY 2016

LOCALITY

urban design study

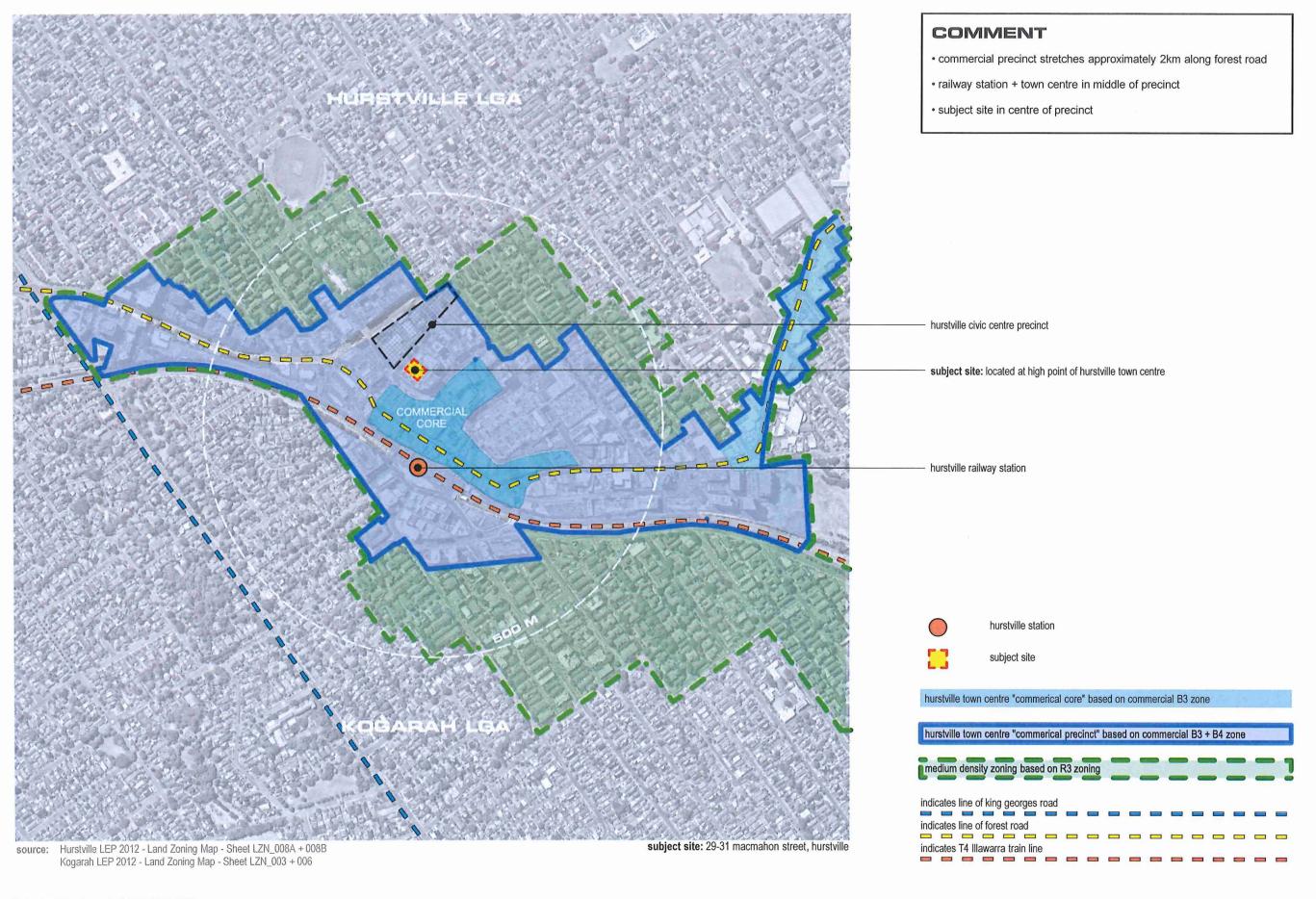
29-31 Macmahon Street, HURSTVILLE

1610 -

101

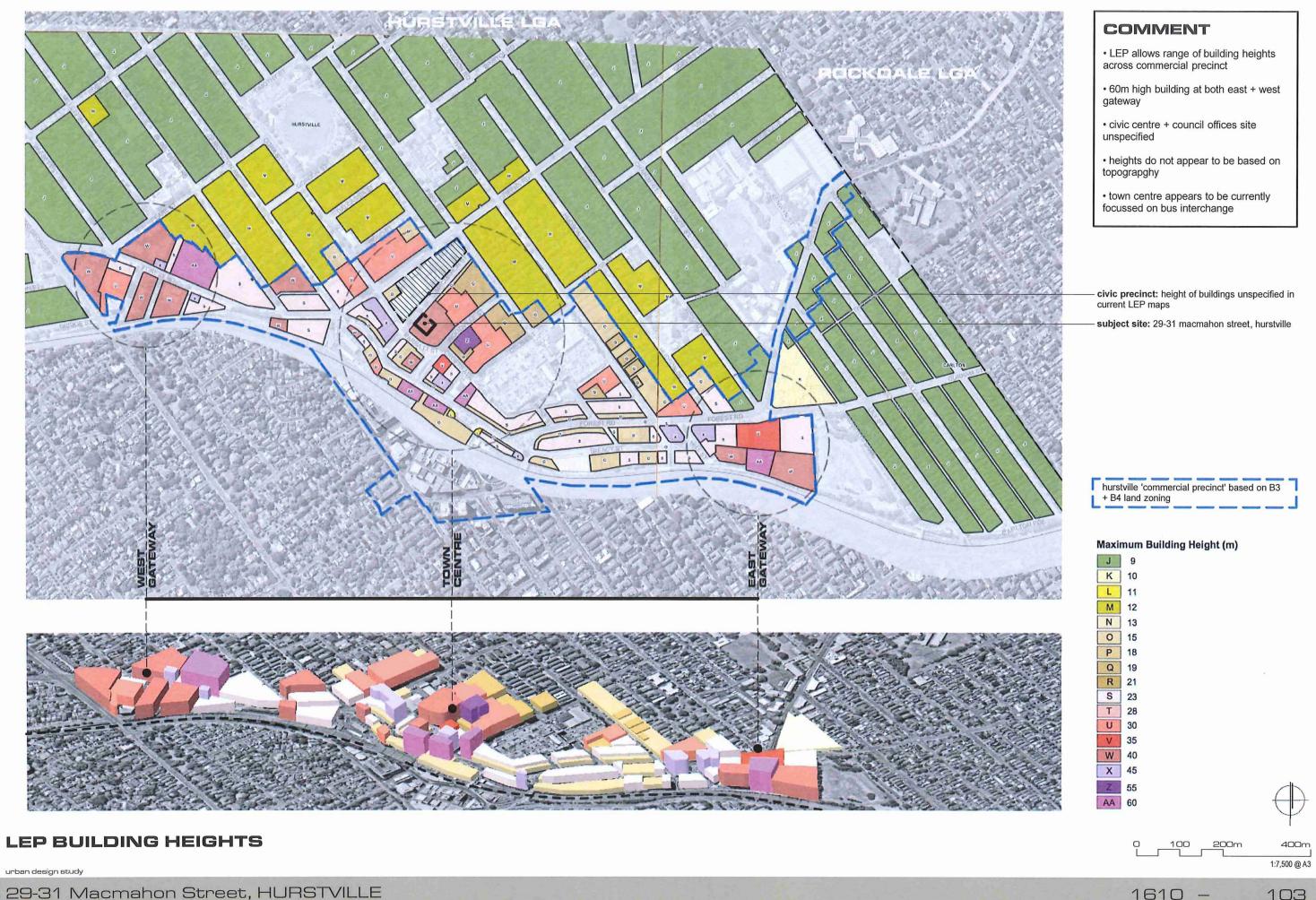
kennedy associates architects level 3 / 1 booth street annandale 2038 p + 61 2 9557 6466 f + 61 2 9557 6477 nominated architect- steve kennedy-registration no. 5828

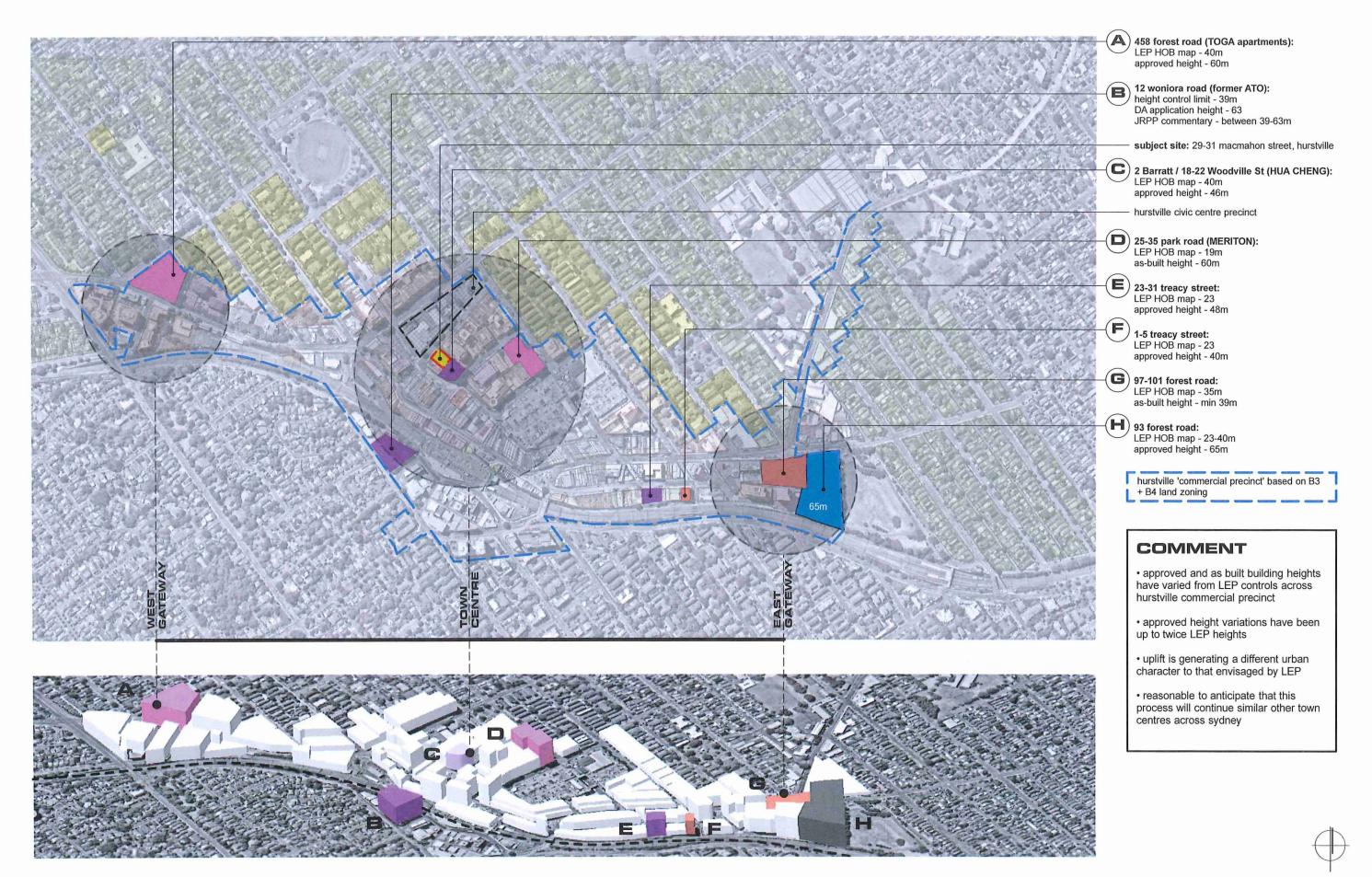
\_500m



# WIDER CONTEXT

200m 400m 1:7,500 @ A3



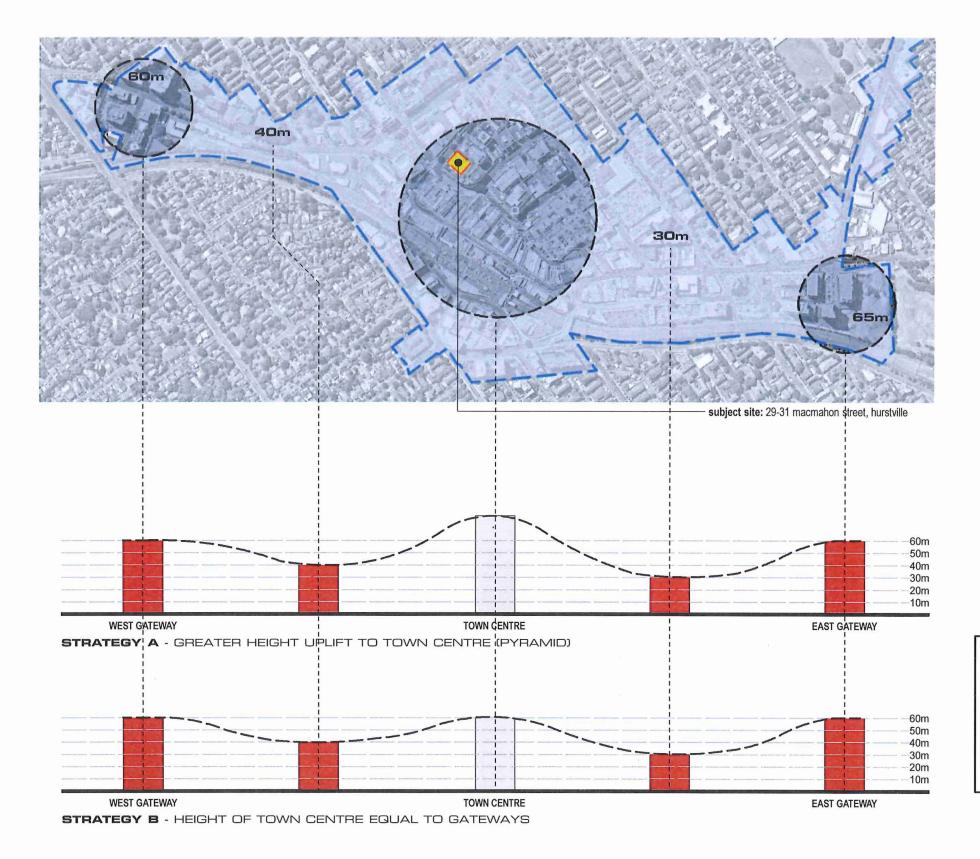


**WIDER CONTEXT - BUILDING HEIGHTS** 

urban design study

100 \_ 200m

400m 1:7,500 @ A3



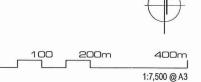
# COMMENT

- based on existing controls + as built data, height of town centre to be similar in scale to gateway buildings
- potential exists to increase height in town centre to bring focus to centre, similar to other town centres (pyramid)

# **URBAN DEVELOPMENT STRATEGY**

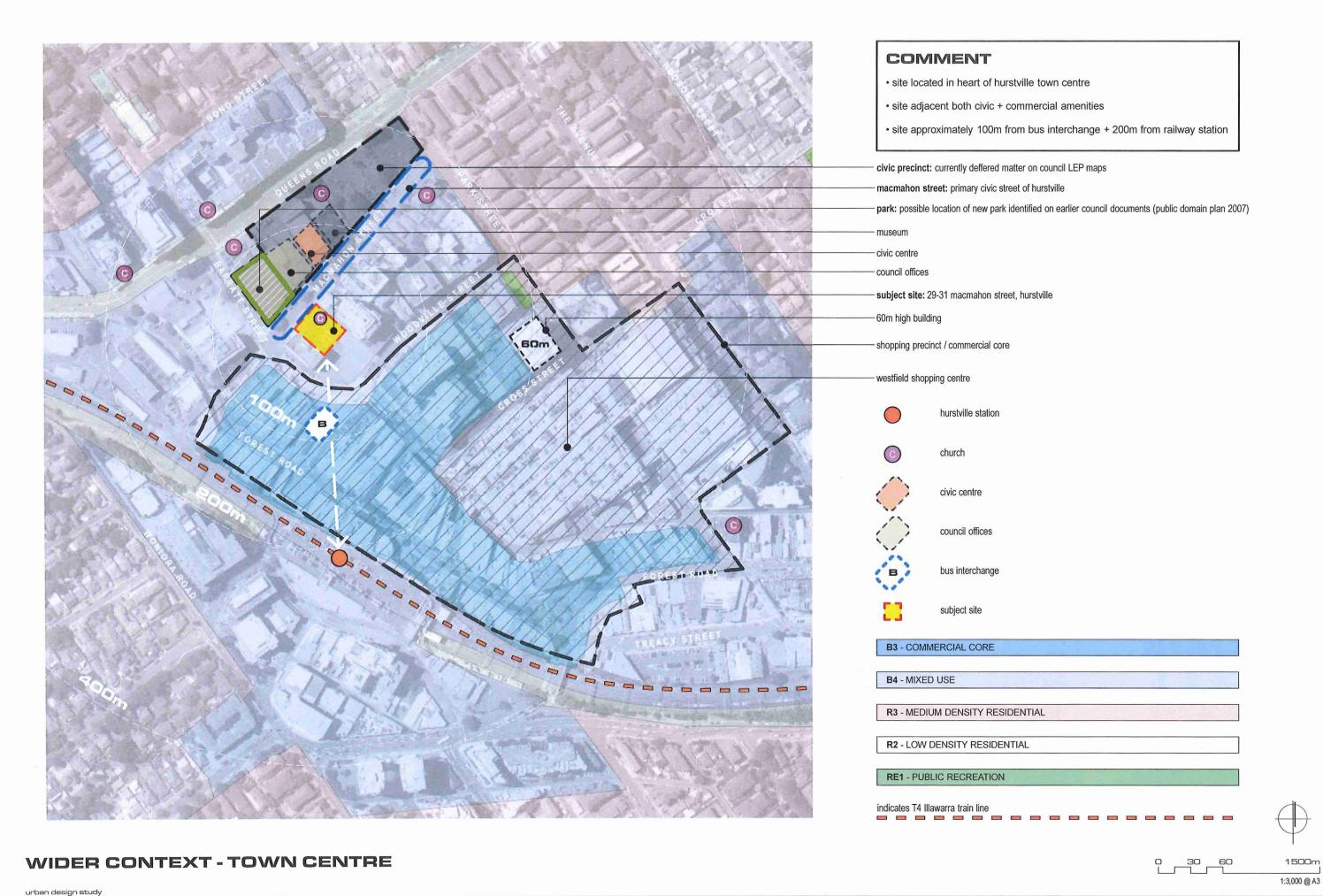
urban design study

29-31 Macmahon Street, HURSTVILLE




1610 -

105



29-31 Macmahon Street, HURSTVILLE

1610 -



# COMMENT

- subject site in zone already consisting of buildings of up to 60m in height
- subject site located towards southern end of macmahon street where overshadowing will have least impact on amenity of other buildings
- subject site located in prime location for urban intensification (off main traffic routes, overlooking civic precinct immediately adjacent transport and amenities)

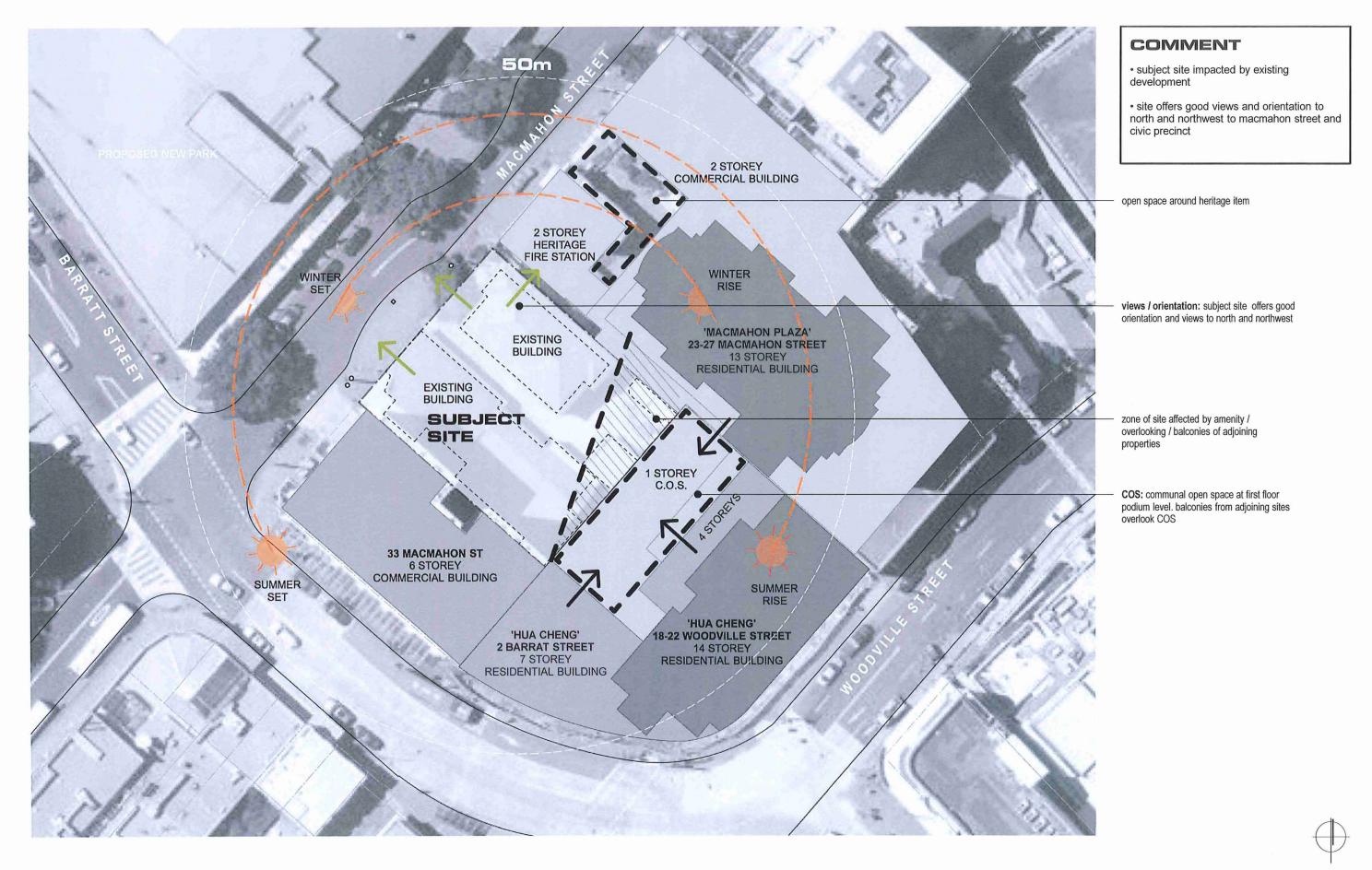
civic precinct: currently deffered matter on council LEP maps / previously shown as 55m

subject site: 29-31 macmahon street, hurstville

# Maximum Building Height (m)

J	9
K	10
L	11
M	12
N	13
0	15
P	18
Q	19
R	21
S	23
T	28
U	30
V	35
W	40
X	45
Z	55
AA	60





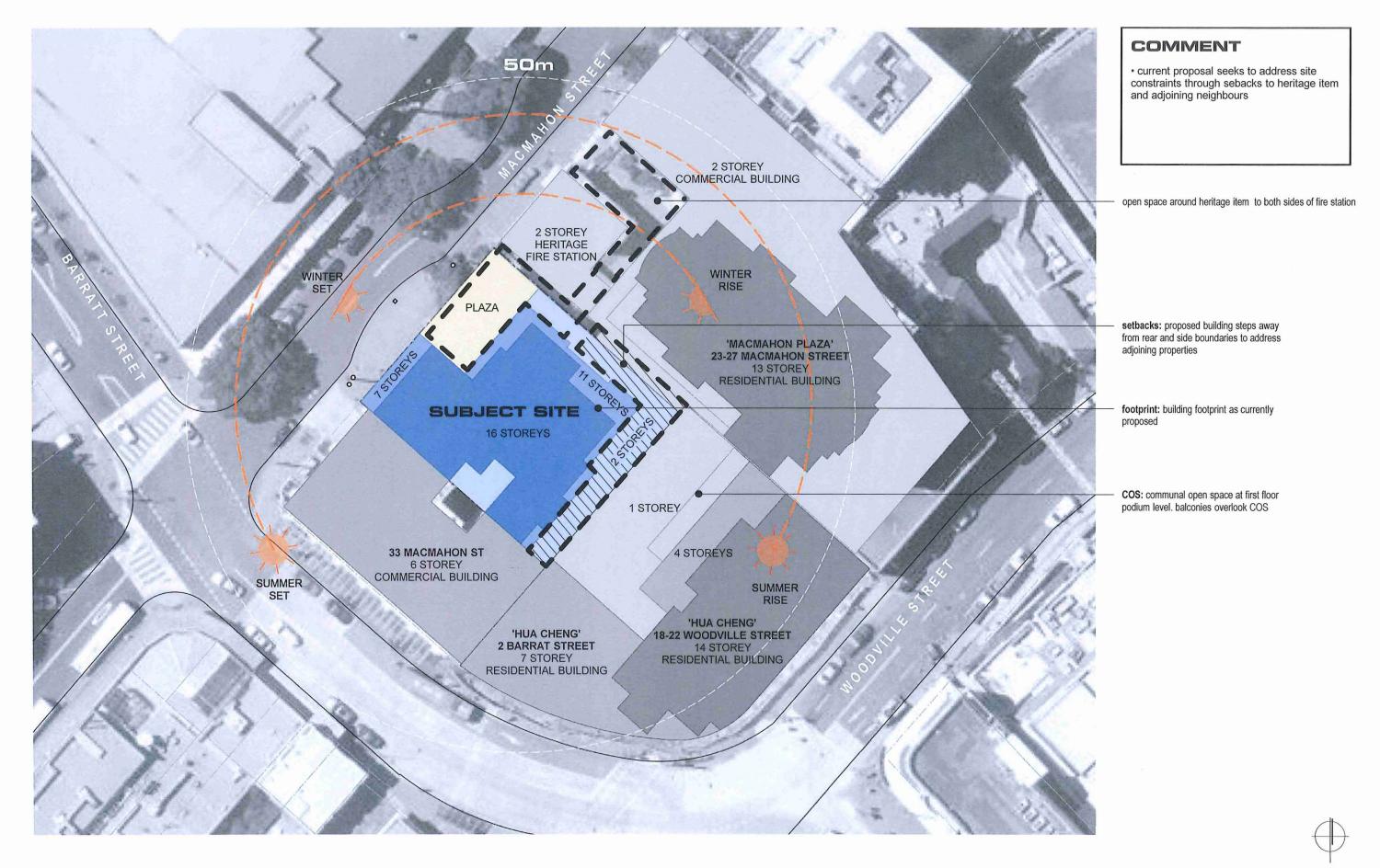
# **IMMEDIATE CONTEXT**

urban design study

29-31 Macmahon Street, HURSTVILLE

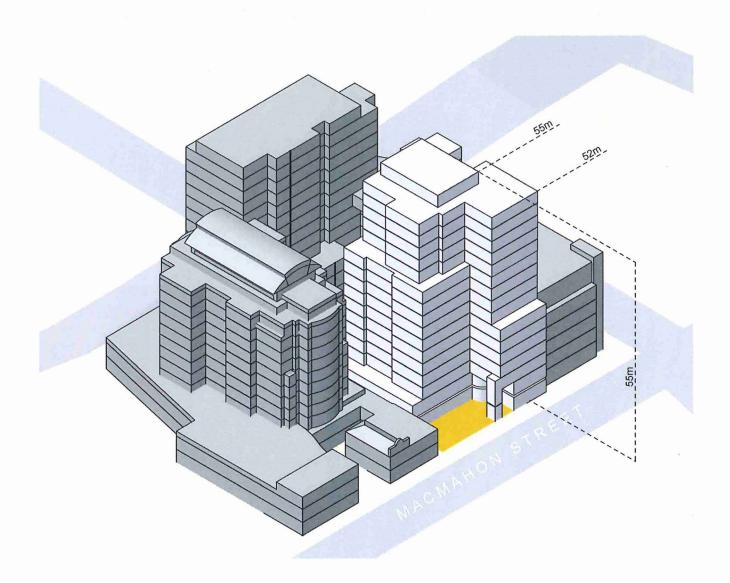
kennedy associates architects level 3 / 1 booth street annandale 2038 p + 61 2 9557 6466 f + 61 2 9557 6477 nominated architect-steve kennedy-registration no. 5828

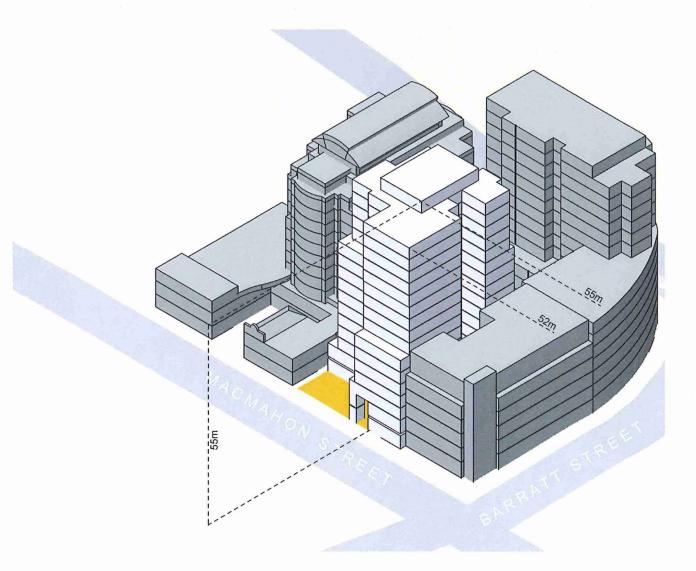
1:500 @ A3



# **ORIGINAL SCHEME - FOOTPRINT**

5 10 25m 1:500 @ A3





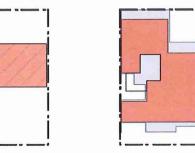
# COMMENT

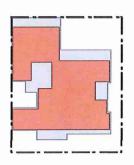
- current proposal provides highly modelled and stepped building form
- height of building varies between 2,7,11 and 16 storeys
- proposed height of 55m appears to fit within existing context.

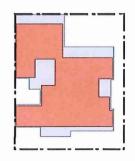
# ORIGINAL SCHEME - MASSING STUDIES BASED ON CURRENT PROPOSAL

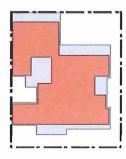


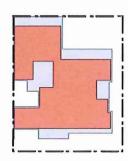












LEVEL 01

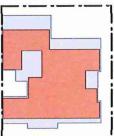
LEVEL 02

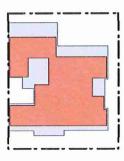
LEVEL 03

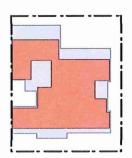
LEVEL 04

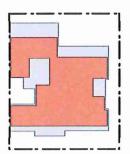
LEVEL 05

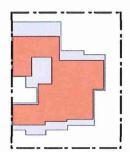
LEVEL 06

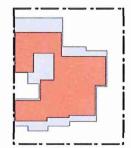


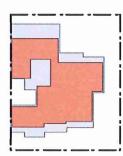












LEVEL 07

LEVEL 08

LEVEL 09

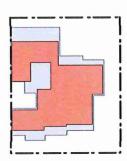
LEVEL 10

Site Area

LEVEL 11

LEVEL 12

LEVEL 13





GFA proposed FSR proposed

SUMMARY

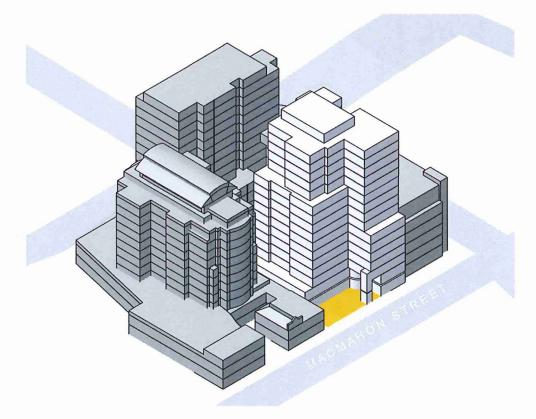
permissible GFA

LEP permissible FSR

1113 sq m 4.5 : 1 5008 sq m

k b

nom 7530 sq m 6.8 : 1

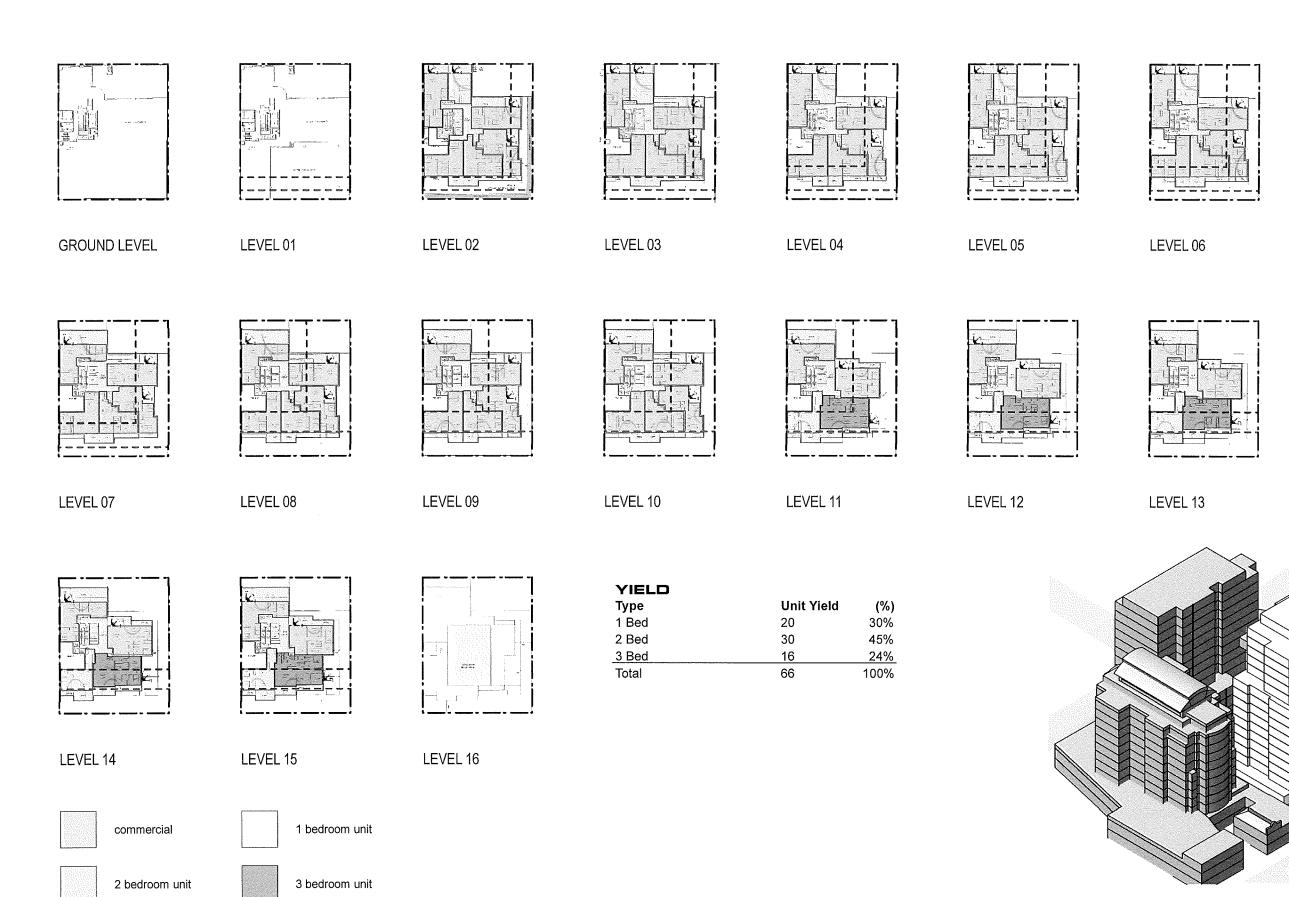


LEVEL 14

LEVEL 15

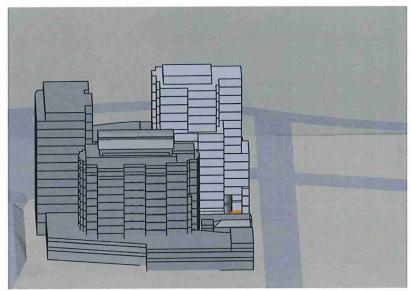
ORIGINAL SCHEME - FSR ANALYSIS - AS PER PLANNING PROPOSAL

0 10 20 50m 1:1000 @A3

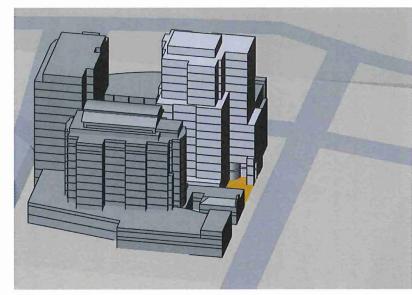


# ORIGINAL SCHEME - YIELD ANALYSIS - AS PER PLANNING PROPOSAL

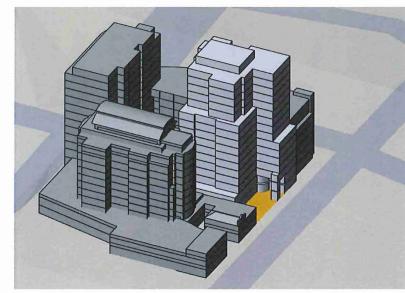
0 10 20 50m 1:1000 @ A3



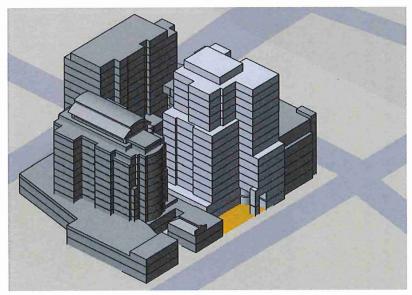
9am - winter sun



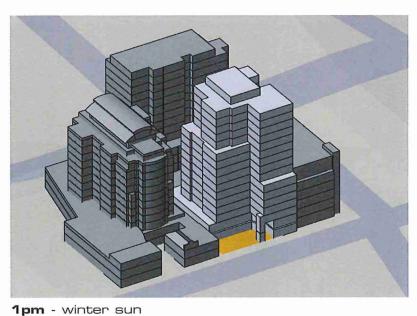
10am - winter sun

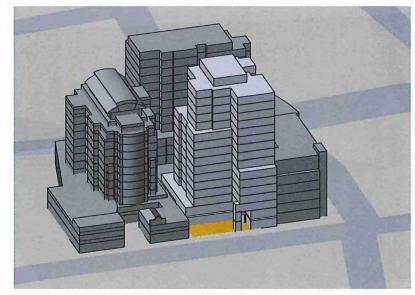


11am - winter sun



12pm - winter sun



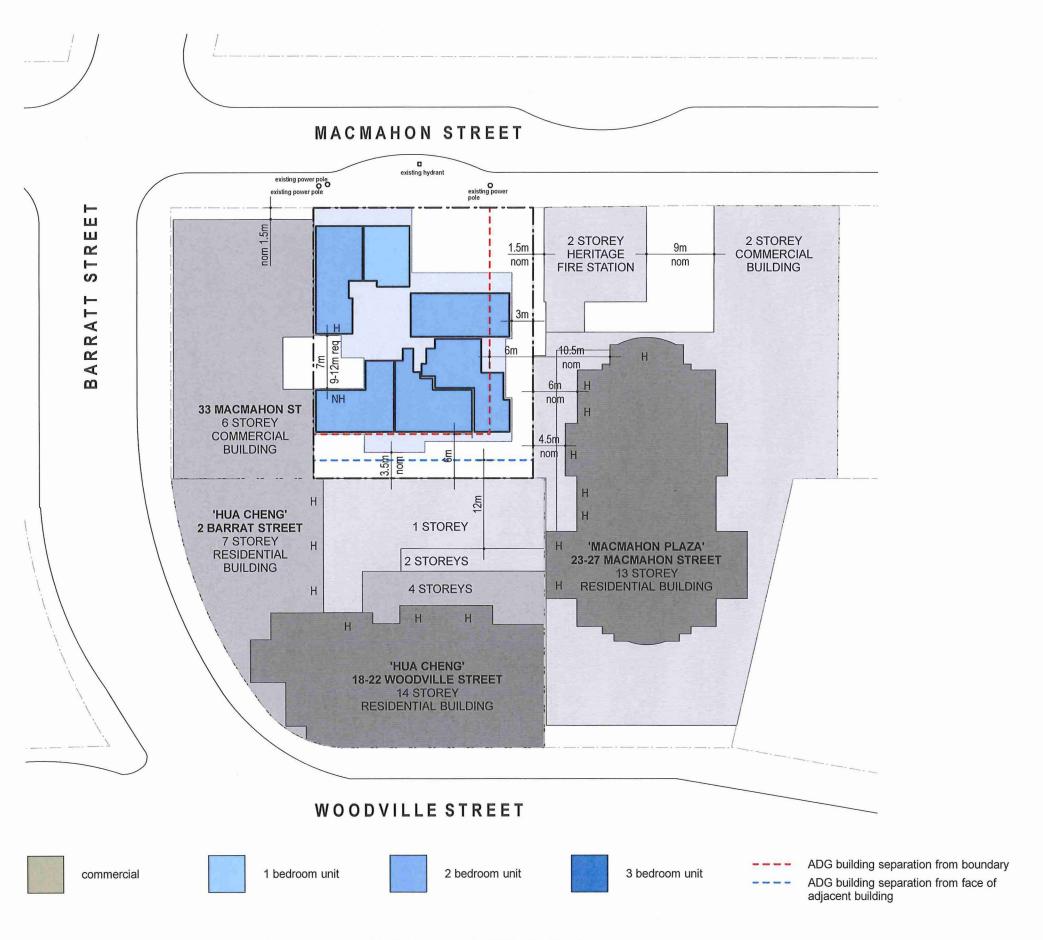


2pm - winter sun



3pm - winter sun

# **ORIGINAL SCHEME - SOLAR ANALYSIS**

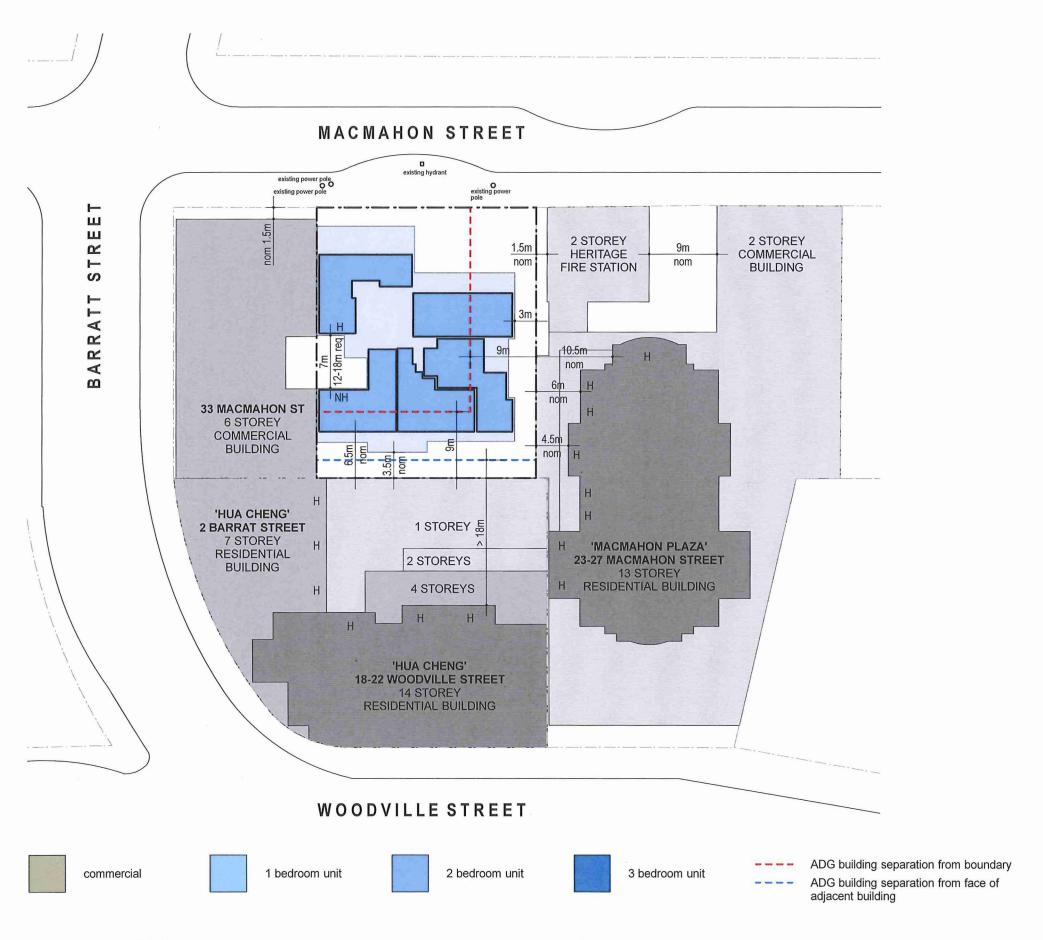


# **ORIGINAL SCHEME - ADG ANALYSIS - LEVELS 2-6**

0 5 10 25m 1:500@A3

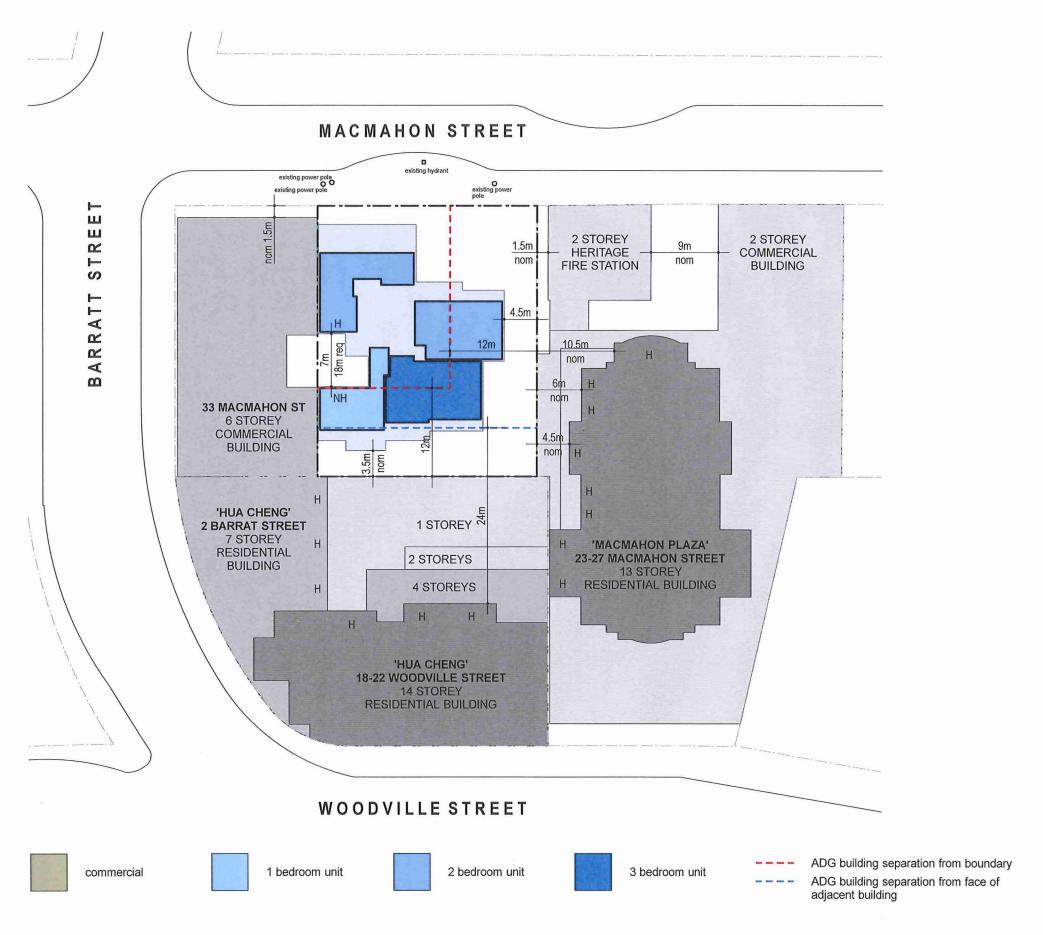
urban design study

29-31 Macmahon Street, HURSTVILLE



# **ORIGINAL SCHEME - ADG ANALYSIS - LEVELS 7-10**

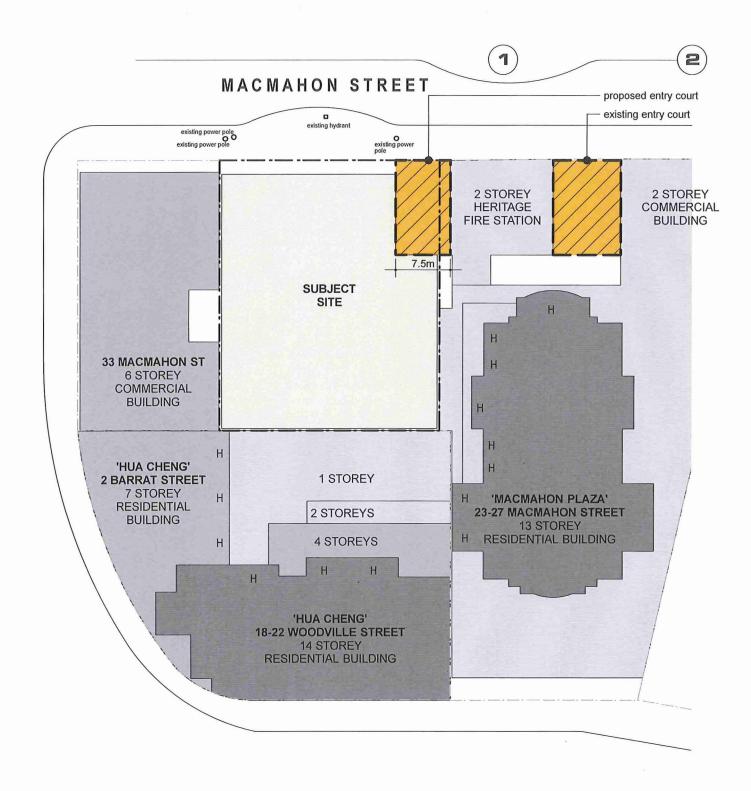
25m 1:500 @ A3



# **ORIGINAL SCHEME - ADG ANALYSIS - LEVELS 11-15**

25m 1:500 @ A3

# PART 2



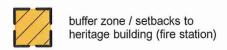
HERITAGE INTERFACE - GROUND PLANE



SITE PHOTO 1 - HERITAGE FIRE STATION



SITE PHOTO 2 - HERITAGE FIRE STATION



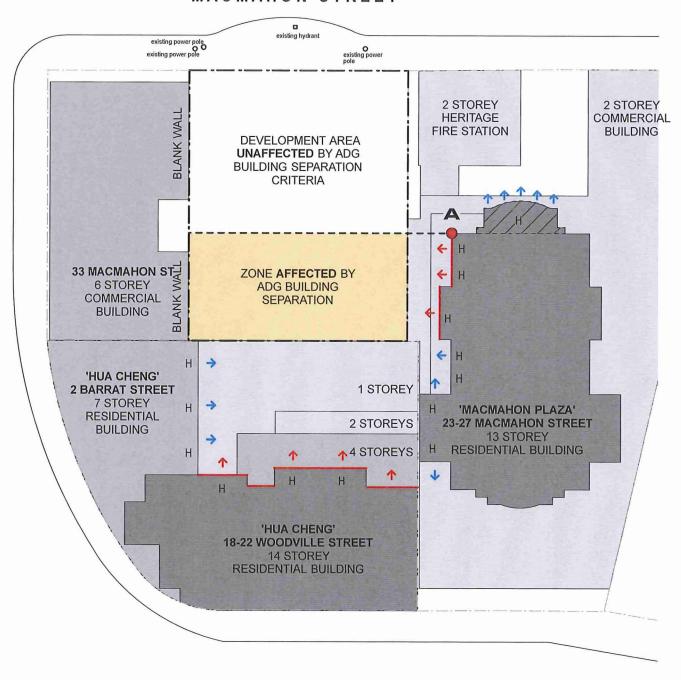
# HERITAGE INTERFACE

25m 1:500 @ A3

urban design study

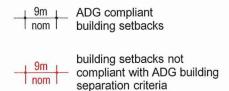
# MACMAHON STREET existing hydrant existing power pole existing power pole 2 STOREY 9m 1.5m HERITAGE nom nom FIRE STATION

# MACMAHON STREET



# 2 STOREY COMMERCIAL BUILDING **SUBJECT** nom 10.5m SITE 4m nom 33 MACMAHON ST 6 STOREY COMMERCIAL BUILDING non 1 STOREY 2 8 8 8 'HUA CHENG' **2 BARRAT STREET** 7 STOREY 184 'MACMAHON PLAZA' RESIDENTIAL 23-27 MACMAHON STREET 2 STOREYS BUILDING 13 STOREY H RESIDENTIAL BUILDING 4 STOREYS 'HUA CHENG' 18-22 WOODVILLE STREET 14 STOREY RESIDENTIAL BUILDING

# **NEIGHBOURING SETBACKS**



# **ADG BUILDING SEPARATION ZONE**



site area affected by ADG building separation criteria

habitable spaces with orientation directly onto subject site



point from which application of ADG building separation needs to be considered for the visual privacy and solar amenity of adjacent developments

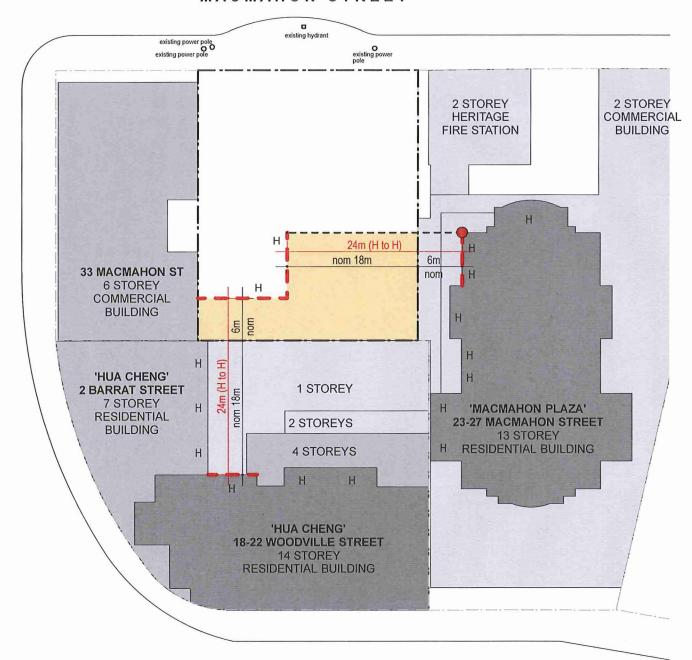
habitable spaces not directly facing onto subject site

# **NEIGHBOURING SETBACKS / BUILDING SEPARATION**

urban design study

1:500 @ A3

# MACMAHON STREET



# ADG 1 - BUILDING SEPARATION INTERPRETATION A

# COMMENT A:

- 24m building separation applied to both adjoining properties, 18-22 Woodville Street, Hurstville & 23 - 27 MacMahon St (ADG P 37)
- ADG overall distance applied as total rather than individual setbacks



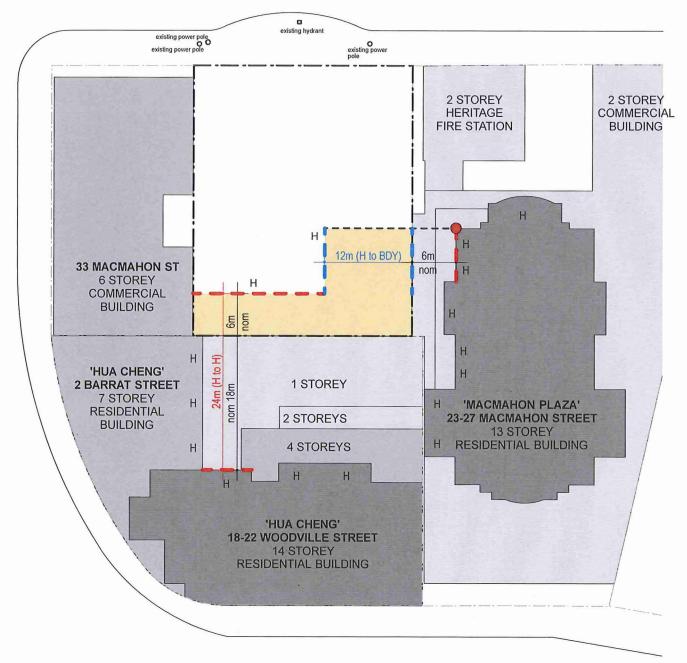
site area affected by ADG building separation criteria

24m separation between habitable spaces

# **ADG COMPLIANCE - BUILDING SEPARATION**

urban design study

# MACMAHON STREET



# ADG 2 - BUILDING SEPARATION INTERPRETATION B

# COMMENT B:

- total of 24m building separation retained between subject site and 18-22 Woodville Street, Hurstville (ADG P 37)
- due to lack of setbacks provided by 23 -27 MacMahon Street limited impacts resulting from building offsets, setback of 12m
- applied to subject site facing 23 27 MacMahon St equal to 50% of ADG criteria (ADG P63)



site area affected by ADG building separation criteria

24m separation between habitable spaces

12m separation between habitable spaces





# MACMAHON STREET existing hydrant existing power pole 2 STOREY 2 STOREY 6m HERITAGE COMMERCIAL FIRE STATION BUILDING **PROPOSED** BUILDING **FOOTPRINT** 33 MACMAHON ST 6 STOREY COMMERCIAL BUILDING 'HUA CHENG' **2 BARRAT STREET** 1 STOREY COMMERCIAL **6 STOREY RESIDENTIAL** 'MACMAHON PLAZA' 23-27 MACMAHON STREET 2 STOREYS COMMERCIAL 11 STOREYS RESIDENTIAL 'HUA CHENG' 18-22 WOODVILLE STREET 1 STOREY COMMERCIAL 13 STOREYS RESIDENTIAL BUILDING

# PROPOSED - GROUND LEVEL

# **COMMENT:**

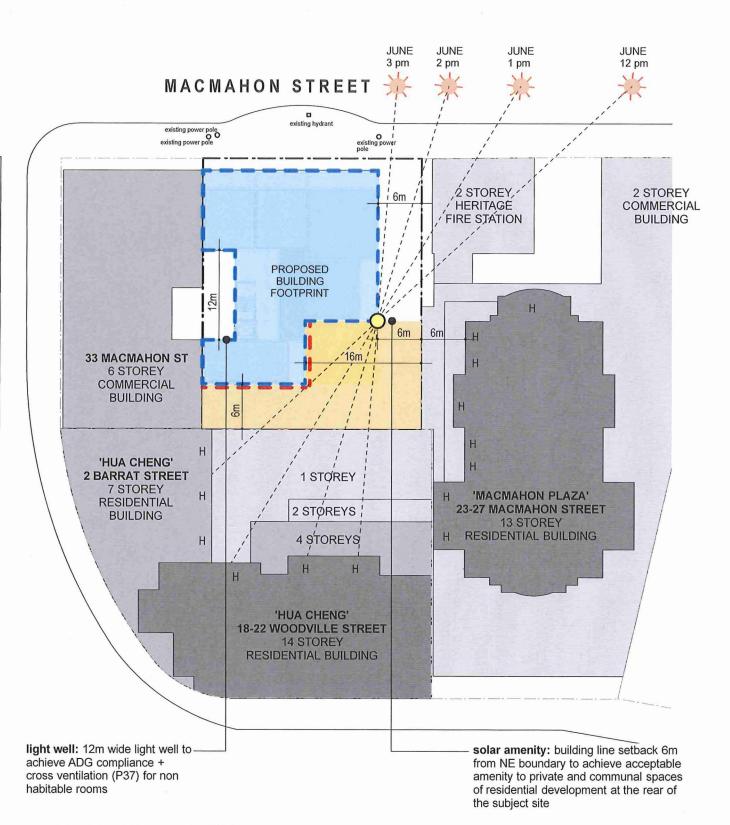
ground level occupies entire site excluding forecourt and light well



proposed building footprint

urban design study

# ADG COMPLIANCE - PROPOSED



# PROPOSED - UPPER FLOORS

# **COMMENT:**

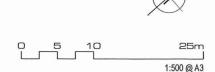
upper level massing established by setbacks and solar impacts



proposed building footprint

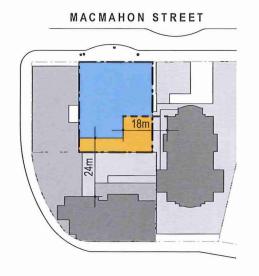


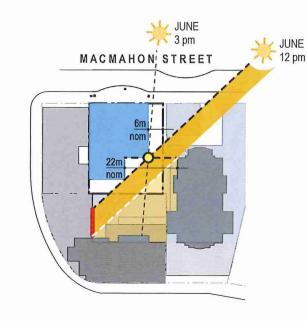
building separation zone



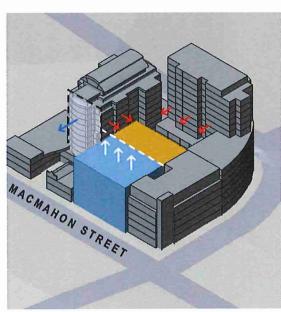
# MACMAHON STREET






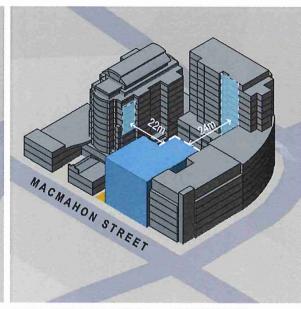














ADG AFFECTED AREAS

ADG INTERPRETATION - A

ADG INTERPRETATION - B

ADG COMPLIANCE - PROPOSED

PROPOSED FOOTPRINT / MASSING

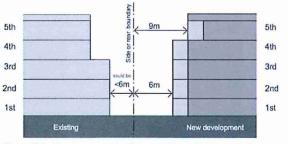



Figure 3F.3 New development adjacent to existing buildings should provide adequate separation distances to the boundary in accordance with the design criteria

# **BUILDING SEPARATION SUMMARY**

1:500 @ A3



# **OPTION A:**

Building based on stepped building form at street frontage with:

- 4 storey street facade
- indent above 4 storeys in north east corner stepping back from heritage item
- 15 storey (nom 58m high & 15m wide) tower element on MacMahon Street (excluding lift overrun)
- 12 storey (40m) recessed building mass set back from street



# **OPTION B:**

Building based on stepped building form at street frontage with:

- 4 storey street facade
- indent above 4 storeys in north east corner stepping back from heritage item
- 12 storey (40m) building on MacMahon Street
- 15 storey (nom 58m high) recessed building mass set back from street (excluding lift overrun)

# **COMMENT:**

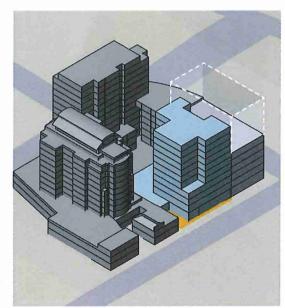
Study shows two potential building envelopes for the site. The options demonstrate that there are a number of acceptable architectural approaches to the development of the site that could successfully address ADG and urban form issues within FSR & Height controls proposed within this study

# IMPACTS:

Both options:

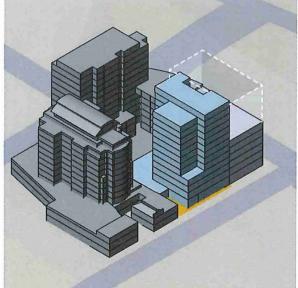
- provide a stepped plan form to the rear of the site opening up both sun and vistas to the Hua Cheng development
- result in very similar impacts on the adjoining properties in terms of solar access

# **BUILDING TYPE OPTIONS**



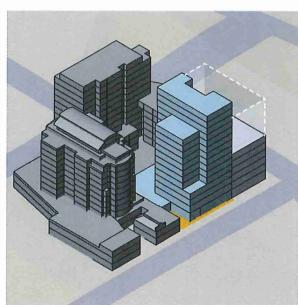
FSR 4.5:1 2 storeys community use 9 storeys residential

height: nom 39m



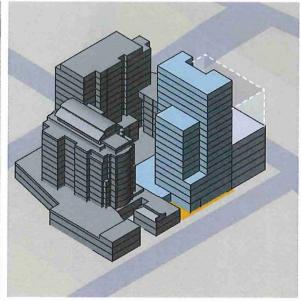
FSR 5.0:1 2 storeys community use 11 storeys residential

height: nom 45m



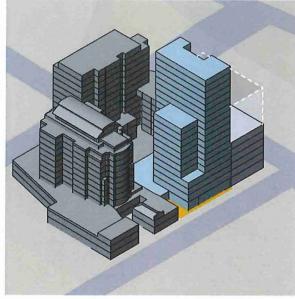
FSR 5.5:1 2 storeys community use 13 storeys residential

height: nom 51m



FSR 6.0:1 2 storeys community use 15 storeys residential

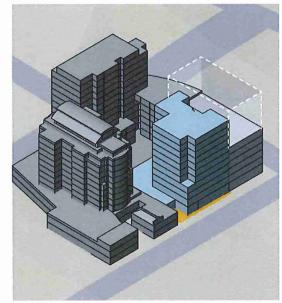
height: nom 58m



FSR 6.5:1 2 storeys community use 17 storeys residential

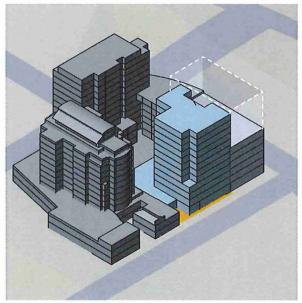
height: nom 64m

# **OPTION A**



FSR 4.5:1 2 storeys community use 9 storeys residential

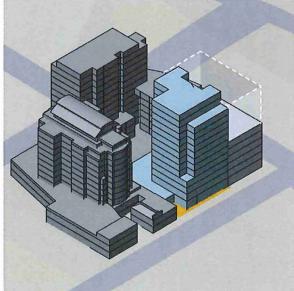
height: nom 39m



kennedy associates architects level 3 / 1 booth street annandale 2038 p + 61 2 9557 6466 f + 61 2 9557 6477 nominated architect- steve kennedy-registration no. 5828

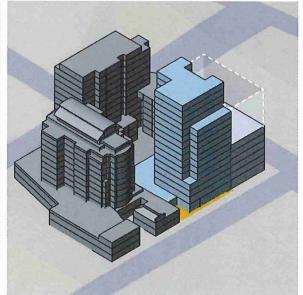
FSR 5.0:1 2 storeys community use 10 storeys residential

height: nom 42m



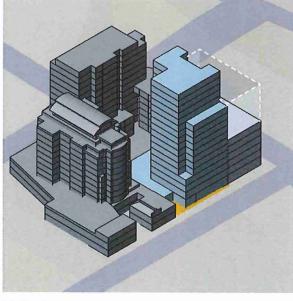
FSR 5.5:1 2 storeys community use 12 storeys residential

height: nom 48m



FSR 6.0:1 2 storeys community use 14 storeys residential

height: nom 55m



FSR 6.5:1 2 storeys community use 15 storeys residential

height: nom 58m

# NOTE:

heights indicated **include** parapets and lift over runs

# **OPTION B**

# **BUILDING TYPE OPTIONS - COMPARISON**

# MACMAHON STREET existing hydrant existing power pole o O existing power pole existing power pole 6m nom 1 STOREY 2 STOREYS

# typical level - 2-3 GFA = nom 425m<sup>2</sup> per floor



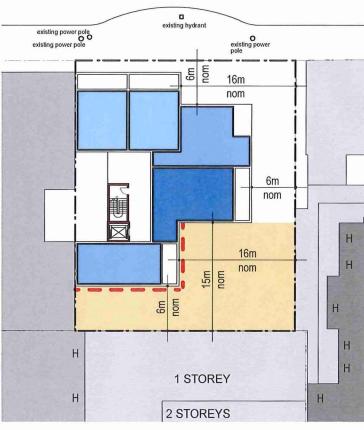


2 BED





# MACMAHON STREET

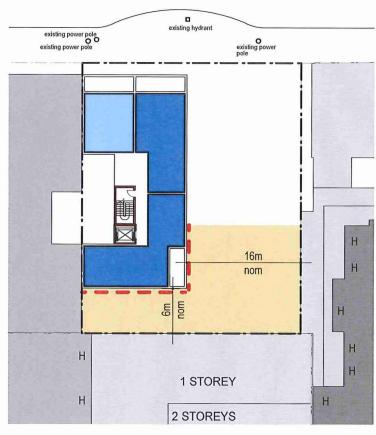


typical level - 4-11 GFA = nom 400m<sup>2</sup> per floor

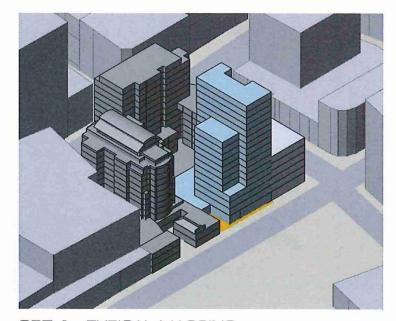
proposed building

separation zone

# MACMAHON STREET



typical level - 12+ GFA = nom 275m<sup>2</sup> per floor



**OPT A - TYPICAL MASSING** 

# **OPT A-LAYOUT SUMMARY**

urban design study

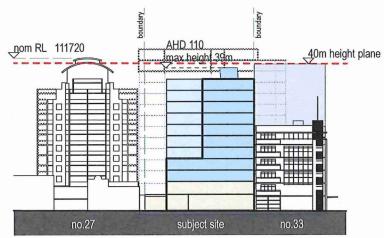
1:500 @ A3

208









elevation - macmahon street

# no.27 subject site no.33

elevation - macmahon street

# A

# FSR **4.5** : **1** (OPTA.1)

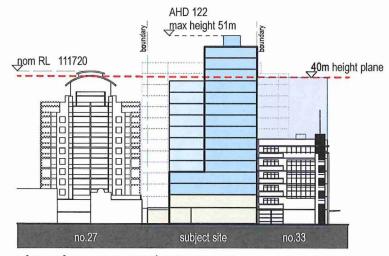
# SUMMARY

Site Area	1113 sq m
LEP permissible FSR	4.5:1
permissible GFA	5008 sq m
GFA proposed	5000 sq m
FSR proposed	4.5 : 1
HEIGHT	
height in storeys	11
height to FCL of upper	
most floor	nom 36m

# FSR **5.0** : **1** (OPTA.2)

# SUMMARY

Site Area LEP permissible FSR	1113 sq m 4.5 : 1
permissible GFA GFA proposed	5008 sq m 5700 sq m
FSR proposed	5 : 1
HEIGHT	
height in storeys height to FCL of upper	13
most floor	nom 42m
max height	nom 45m



elevation - macmahon street

# FSR **5.5** : **1** (OPTA.3)

# SUMMARY

Site Area	1113 sq m
LEP permissible FSR	4.5 : 1
permissible GFA	5008 sq m
GFA proposed	6096 sq m
FSR proposed	5.5 : 1
HEIGHT	
height in storeys	15
height to FCL of upper	
most floor	nom 48m
max height	nom 51m






# OPT A - FSR / HEIGHT STUDIES A

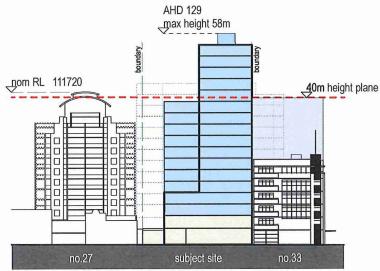
max height

urban design study

MAY 2016

nom 39m





elevation - macmahon street



# FSR **6.0**: **1** (OPTA.4)

# SUMMARY

Site Area	1113 sq m
LEP permissible FSR	4.5 : 1
permissible GFA	5008 sq m
GFA proposed	6700 sq m 6 : 1
FSR proposed	6.1
HEIGHT height in storeys	17

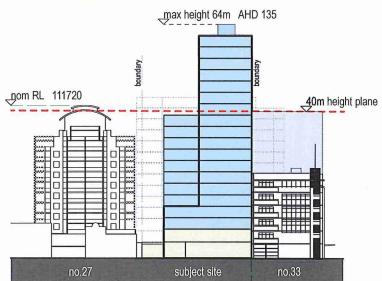
# OPT A - FSR / HEIGHT STUDIES B

most floor

max height

height to FCL of upper





elevation - macmahon street

# FSR **6.5**: **1** (OPTA.5)

# SUMMARY

Site Area	1113 sq m
LEP permissible FSR	4.5 : 1
permissible GFA	5008 sq m
GFA proposed	7200 sq m
FSR proposed	6.5 : 1
HEIGHT	
height in storeys	19
height to FCL of upper	
most floor	nom 61m
max height	nom 64m



0 10 20 50m 1:1000 @ A3

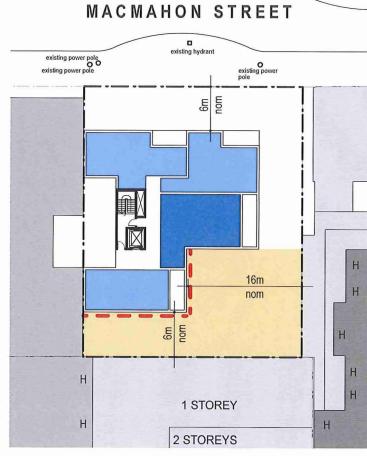
urban design study

nom 55m

nom 58m

# MACMAHON STREET existing power pole existing power pole nom 1 STOREY 2 STOREYS

# MACMAHON STREET existing hydrant existing power pole existing power pole nom 1 STOREY 2 STOREYS



typical level - 12+ GFA = nom 345m<sup>2</sup> per floor

typical level - 2-3 GFA = nom 410m<sup>2</sup> per floor



1 BED



2 BED






proposed building separation zone

GFA = nom 400m<sup>2</sup> per floor

typical level - 4-11



OPT B - TYPICAL MASSING

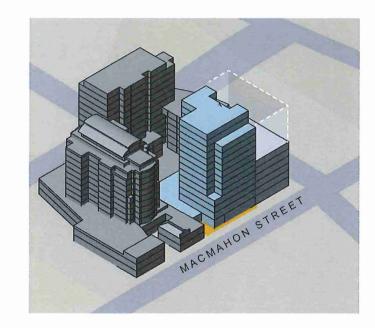
# **OPT B-LAYOUT SUMMARY**

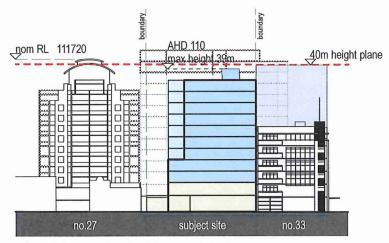
urban design study

1:500 @ A3

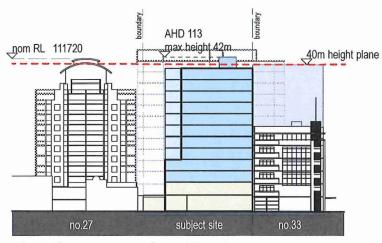








elevation - macmahon street



1112 ca m

nom 42m

elevation - macmahon street

# AHD 119 max height 48m nom RL 111720 no.27 subject site no.3

elevation - macmahon street

B

FSR **4.5** : **1** (OPT B.1)

# SUMMARY

Site Area	1113 sq m
LEP permissible FSR	4.5 : 1
permissible GFA	5008 sq m
GFA proposed	5000 sq m
FSR proposed	4.5 : 1
HEIGHT height in storeys height to FCL of upper	11

nom 36m

nom 39m

# FSR **5.0 : 1** (OPT B.2)

### SUMMARY Site Area

max height

Site Area	1113 sq m
LEP permissible FSR	4.5 : 1
permissible GFA	5008 sq m
permissions of 7.	0000 04 111
CEA proposed	E700 ag m
GFA proposed	5700 sq m
FSR proposed	5:1
HEIGHT	
height in storous	12
height in storeys	12
height to FCL of upper	
most floor	nom 39m

# FSR **5.5** : **1** (OPT B.3)

# SUMMARY

Site Area LEP permissible FSR permissible GFA	1113 sq m 4.5 : 1 5008 sq m
GFA proposed FSR proposed	6096 sq m 5.5 : 1
HEIGHT	
height in storeys	14
height to FCL of upper	
most floor	nom 45m
max height	nom 48m



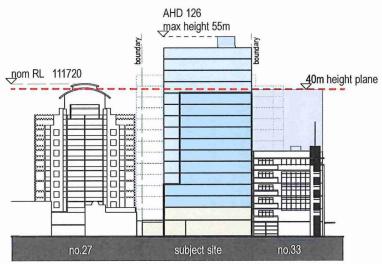
0 10 20 50m 1:1000@A3

40m height plane

# OPT B-FSR / HEIGHT STUDIES A

most floor max height





elevation - macmahon street



# FSR 6.0:1 (OPT B.4)

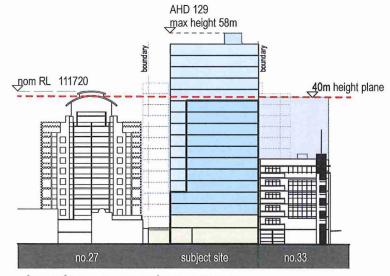
# SUMMARY

Site Area	1113 sq m
LEP permissible FSR	4.5 : 1
permissible GFA	5008 sq m
GFA proposed	6700 sq m
FSR proposed	6 : 1
HEIGHT	

HEIGHT	
height in storeys	16
height to FCL of upper	
most floor	nom 52m
max height	nom 55m

# OPT B-FSR / HEIGHT STUDIES B





elevation - macmahon street

# FSR 6.5 : 1 (OPT B.5)

# SUMMARY

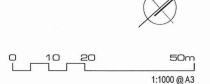
most floor

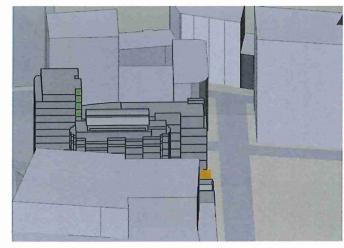
max height

Site Area	1113 sq m
LEP permissible FSR	4.5 : 1
permissible GFA	5008 sq m
politing and	
GFA proposed	7200 sq m
FSR proposed	6.5:1
HEIGHT	
height in storeys	17
height to ECL of upper	

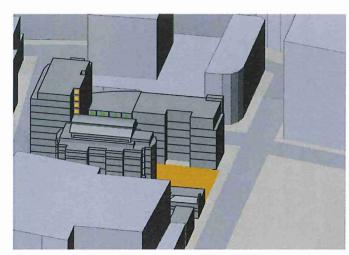
nom 55m

nom 58m

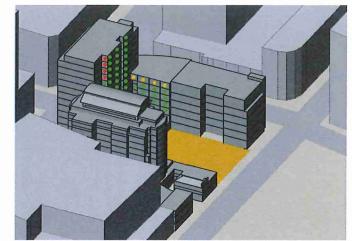




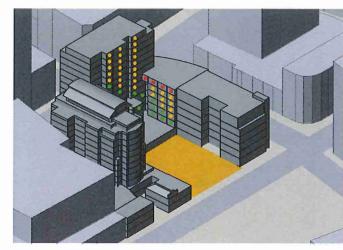
9am - winter sun



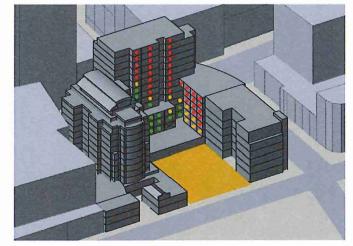
10am - winter sun



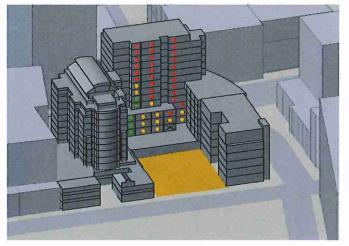
11am - winter sun




12pm - winter sun



1pm - winter sun



2pm - winter sun



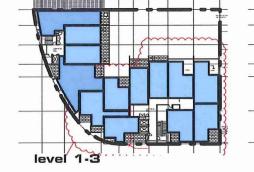
3pm - winter sun

# **SOLAR PERFORMANCE**

Total No. of Units - nom 98

Total Tiol of Office Tiolif			
SOLAR ACCESS		NO UNITS	%
less than 15 mins sun		34	35%
min 15 mins sun	•	1	
min 1hrs sun	0	11	
min 2hrs sun	•	52	53%
	_		





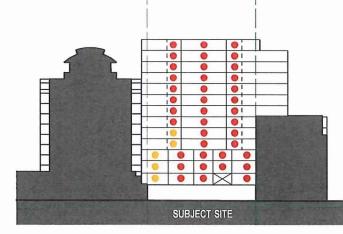
1 BED



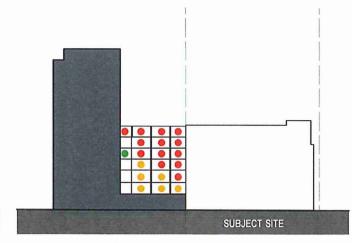
2 BED



3 BED



north west elevation



north east elevation

# **SHADOW ANALYSIS - UNDEVELOPED SITE**

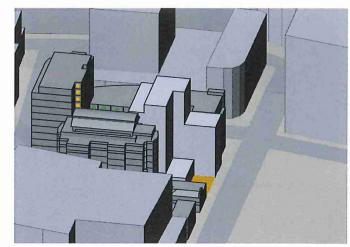
1:1000 @ A3

# **COMMENT:**

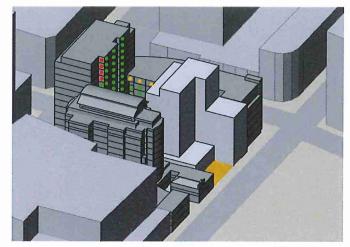
Diagrams show the impacts of the previously proposed building envelope identified in the Hurstville DCP for the subject site. The envelope, which was removed from the current DCP, was based on earlier urban design studies and shows a building which would have resulted in significantly greater impacts on adjoining properties than is now proposed.

Comparison is instructive in that this building form could have been built as a complying development on the site up to 2007 when the new DCP was introduced.

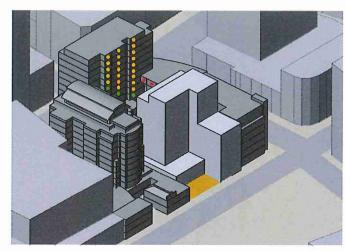
Planning Proposal seeks to improve amenity over that previously anticipated for site.



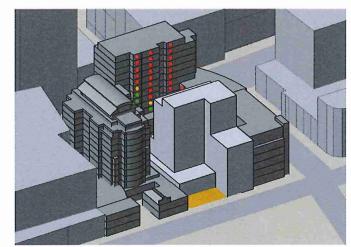
10am - winter sun



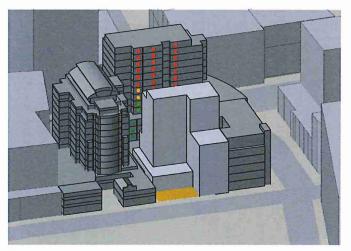
11am - winter sun




12pm - winter sun



1pm - winter sun



2pm - winter sun



3pm - winter sun

# **SOLAR PERFORMANCE**

Total No. of Units - nom 98

SOLAR ACCESS		NO UNITS	%
less than 15 mins sun		61	62%
min 15 mins sun	•	6	
min 1hrs sun	•	7	
min 2hrs sun	•	24	25%

# TYPICAL PLANS - 'HUA CHENG'



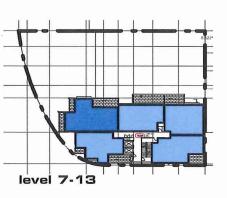
1 BED



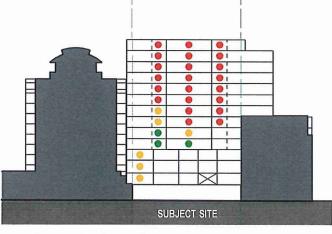




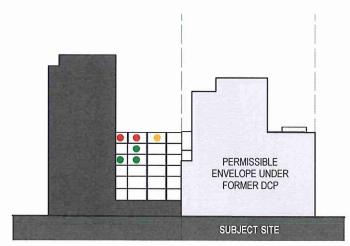




north west elevation




north east elevation



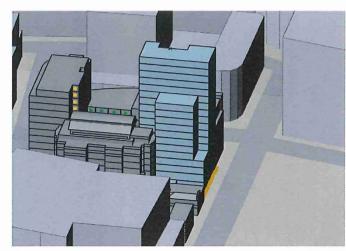
# SHADOW ANALYSIS - FORMER DCP ENVELOPE

urban design study

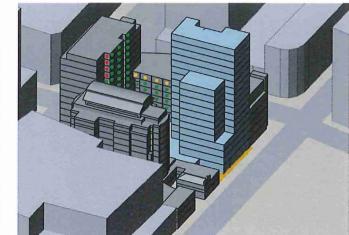
1:1000 @ A3



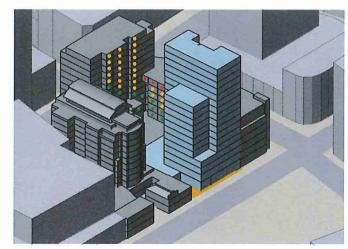
9am - winter sun



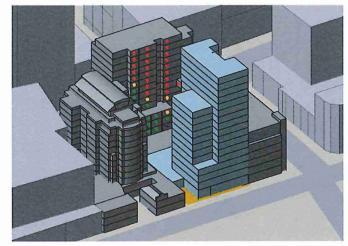
10am - winter sun



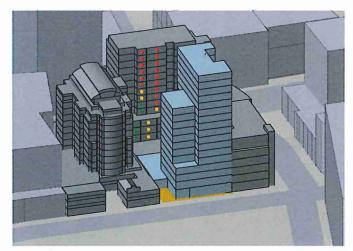
11am - winter sun




12pm - winter sun



1pm - winter sun



2pm - winter sun

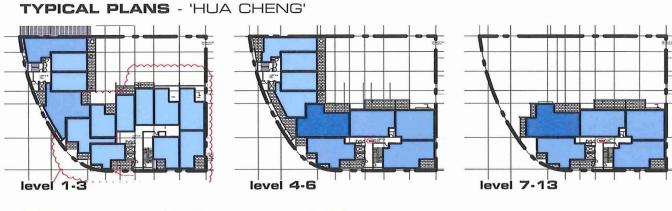


3pm - winter sun

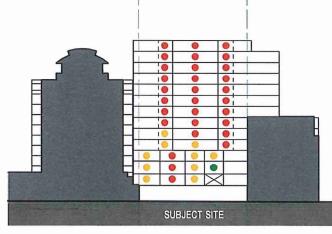
# **SOLAR PERFORMANCE**

Total No. of Units - nom 98

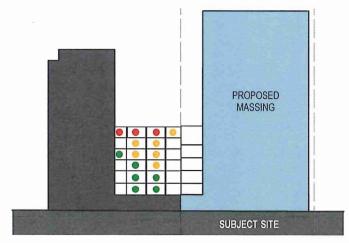
SOLAR ACCESS		NO UNITS	%
less than 15 mins sun		42	42%
min 15 mins sun	•	7	
min 1hrs sun	0	16	
min 2hrs sun	•	33	34%



3 BED



north west elevation



north east elevation



# **SHADOW ANALYSIS - MASSING OPT A.4**

2 BED

urban design study

MAY 2016

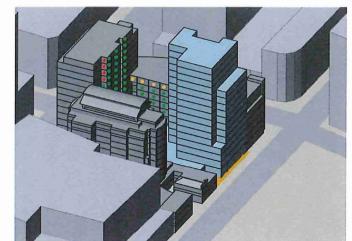
1:1000 @ A3



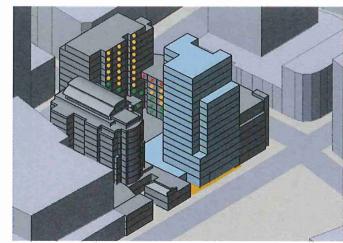
9am - winter sun



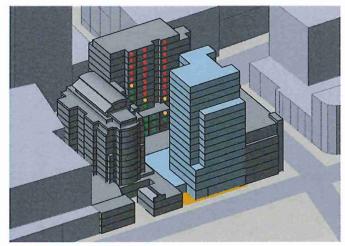
10am - winter sun



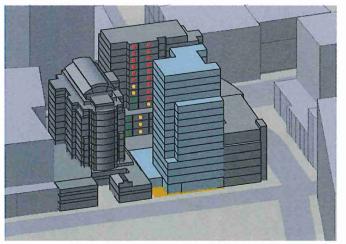
11am - winter sun




12pm - winter sun



1pm - winter sun



2pm - winter sun



SUBJECT SITE

3pm - winter sun

# **SOLAR PERFORMANCE** Total No. of Units - nom 98

Total No. of Office - Horris			
SOLAR ACCESS		NO UNITS	%
less than 15 mins sun		42	42%
min 15 mins sun	•	7	
min 1hrs sun	0	16	
min 2hrs sun	•	33	34%









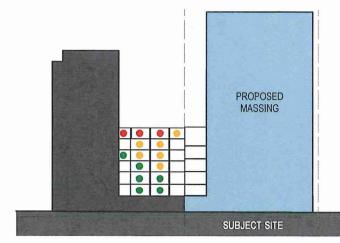






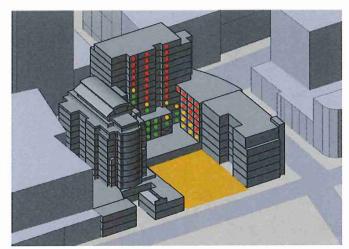


north west elevation

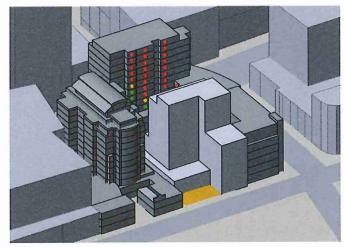


north east elevation

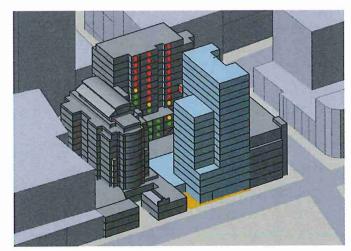
# **SHADOW ANALYSIS - MASSING OPT B.4**



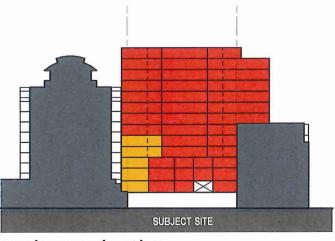
SUBJECT SITE UNDEVELOPED



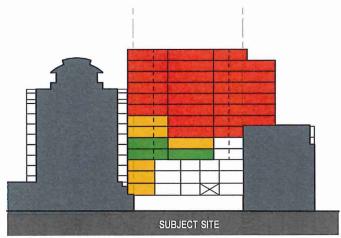
PERMISSIBLE ENVELOPE UNDER FORMER DCP



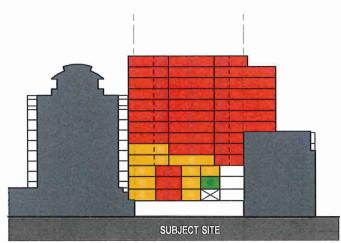
PROPOSED MASSING A.4



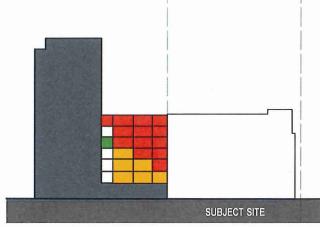
north west elevation 88% receive 2hrs sun



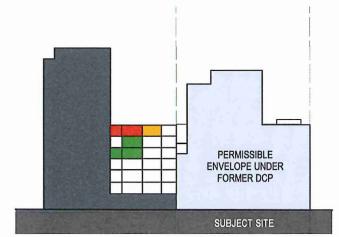
north west elevation 50% receive 2hrs sun



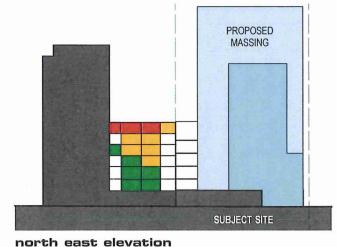
north west elevation 68% receive 2hrs sun



north east elevation 54% receive 2hrs sun



north east elevation 8% receive 2hrs sun



12% receive 2hrs sun

# **29-31 MACMAHON ST UNDEVELOPED**

Total No. of Units - nom 98

SOLAR ACCESS	NO UNITS	%
less than 15 mins sun	34	35%
min 15 mins sun	1	
min 1hrs sun	11	
min 2hrs sun	52	53%

# **PERMISSIBLE ENVELOPE UNDER FORMER DCP**

Total No. of Units - nom 98

Total No. of Units - nom 98		
SOLAR ACCESS	NO UNITS	%
less than 15 mins sun	61	62%
min 15 mins sun	6	
min 1hrs sun	7	
min 2hrs sun	24	25%

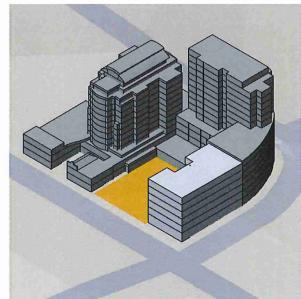
# PROPOSED MASSING

SOLAR ACCESS	NO UNITS	%
less than 15 mins sun	42	42%
min 15 mins sun	7	
min 1hrs sun	16	
min 2hrs sun	33	34%



1:1000 @ A3

**SHADOW ANALYSIS - SUMMARY** 

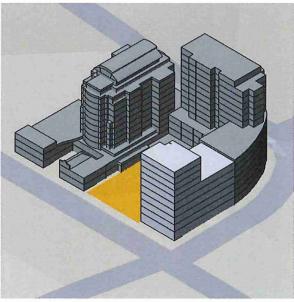


**EXISTING - FSR** 4.5:1 6 storeys commercial

height: nom 24m

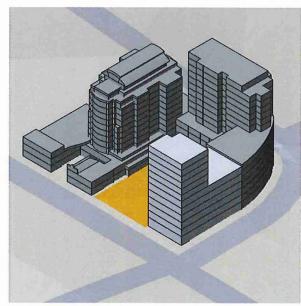


heights indicated exclude parapets and lift over runs



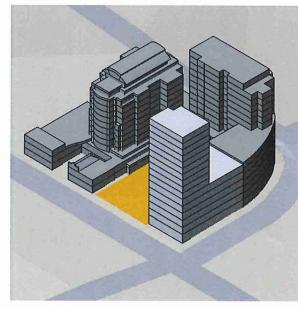
FSR 6.0:1 6 storeys commercial 4 storeys residential

height: nom 37m



FSR 6.5:1 6 storeys commercial 6 storeys residential

height: nom 42m



FSR 7.5:1 6 storeys commercial 10 storeys residential

height: nom 55m



typical plan residential levels

# **COMMENT:**

33 MacMahon Street is an existing 6 storey commercial building on the corner of MacMahon and Barratt Streets

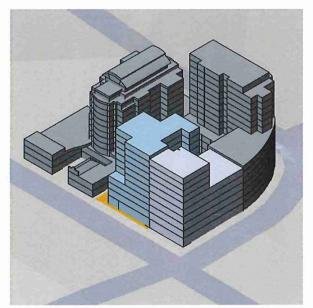
The building was built in 2001
The existing building has a height of 24m and an FSR of approximately 4.5:1 being the maximum currently permissible.

If the site were to be redeveloped to increase its overall height, it is assumed that only the corner portion of the building would be lifted.

# On this basis:

- an increase in height to 40m would achieve an FSR of approximately 6.5:1
- an increase to say 58 / 60mm would achieve an FSR of approximately 7.5:1

# No.33 MACMAHON STREET - FSR ANALYSIS



**DEVELOPMENT HEIGHT** - 40m

SUBJECT SITE

FSR 4.5:1 2 storeys community use 9 storeys residential

FSR 6.0:1 6 storeys commercial 4 storeys residential

33 MACMAHON ST

FSR 5.0:1 2 storeys community use 11 storeys residential

SUBJECT SITE 33 MACMAHON ST

**DEVELOPMENT HEIGHT** - 45m

6 storeys community use 6 storeys residential

**DEVELOPMENT HEIGHT** - 51m

SUBJECT SITE

FSR 5.5:1 2 storeys community use 13 storeys residential 33 MACMAHON ST

**FSR** 7.0:1 6 storeys commercial 8 storeys residential **DEVELOPMENT HEIGHT** - 58m

SUBJECT SITE

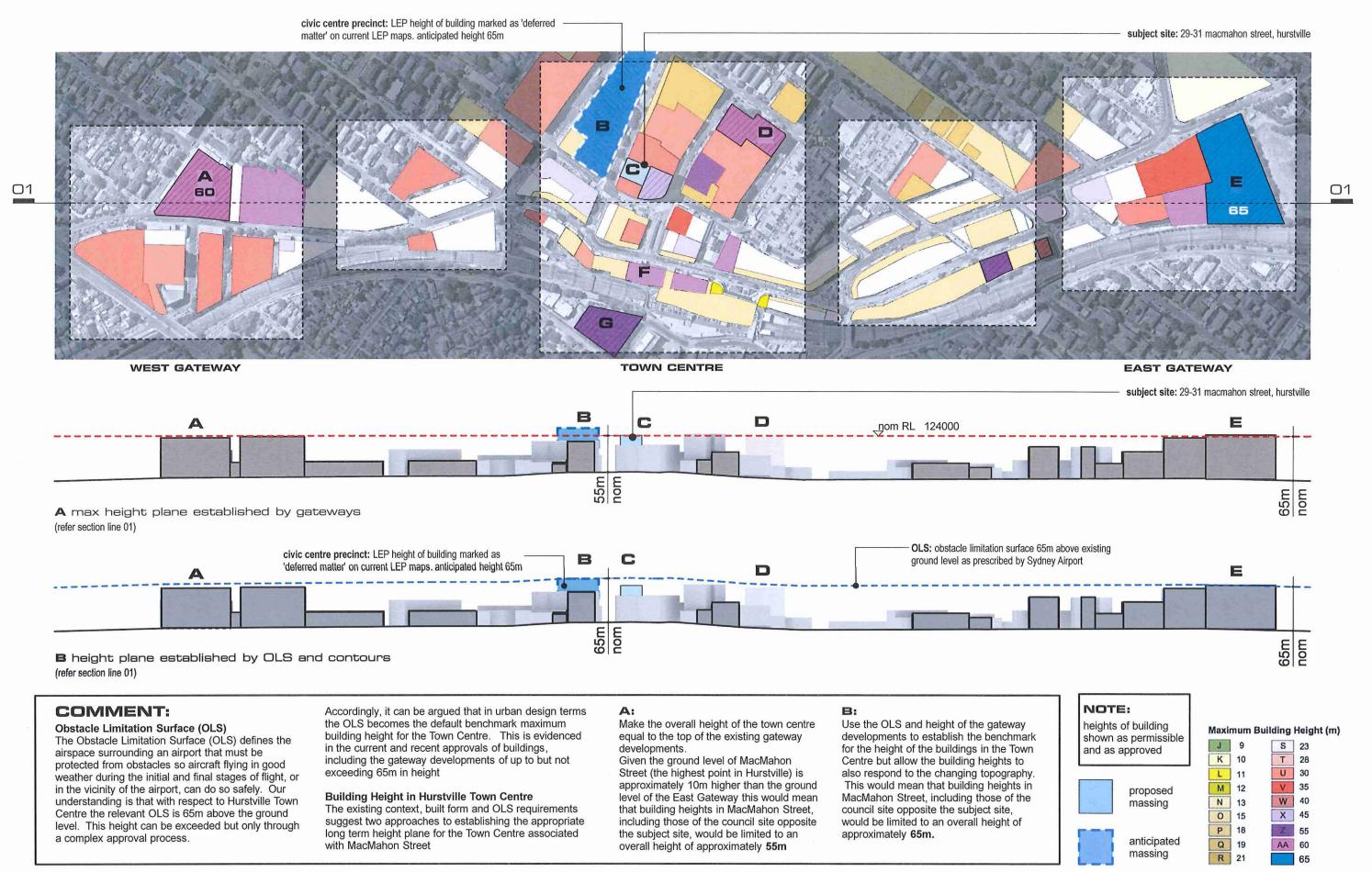
33 MACMAHON ST FSR 6.0:1 FSR 7.5:1

6 storeys commercial 10 storeys residential 2 storeys community use 15 storeys residential

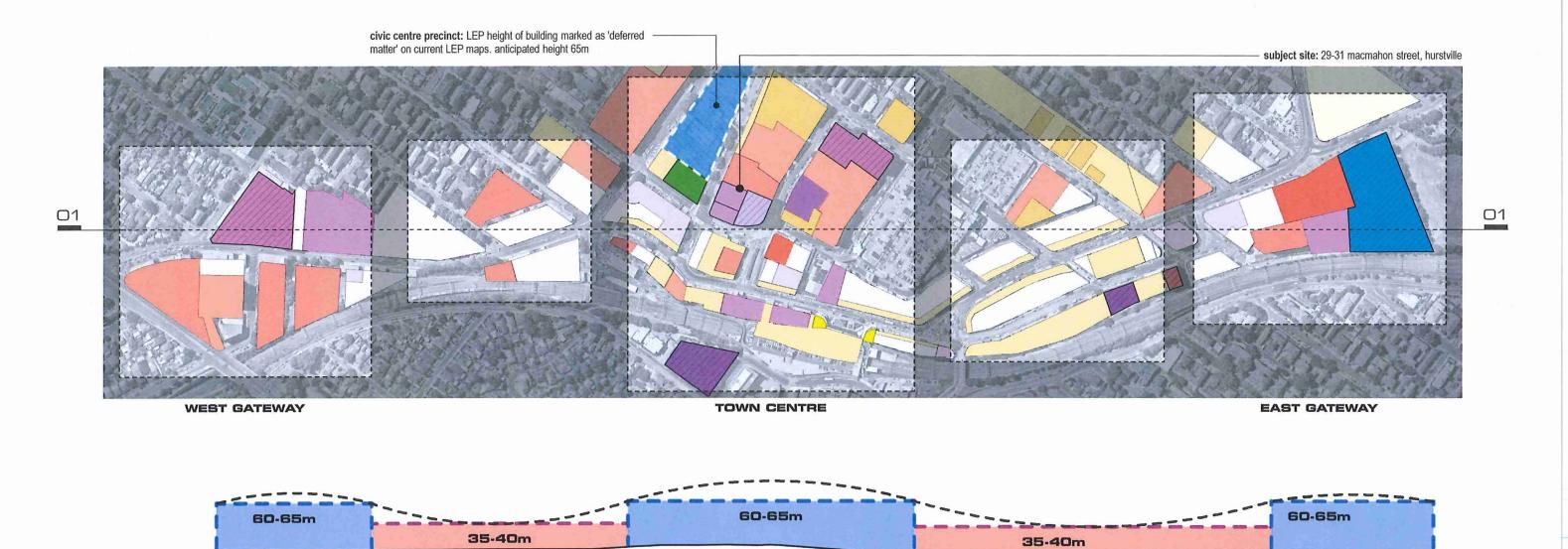
NOTE:

heights indicated include parapets and lift over runs

# **DEVELOPMENT HEIGHT ANALYSIS**



# **HEIGHT CONTEXT A**



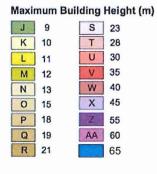
section O1 - anticipated heights across hurstville town centre based on existing development patterns

# **COMMENT:**

The analysis in this study identifies that:

- Hurstville has an identifiable development pattern based on the East and West Gateway locations & the Town Centre
- the Commercial Precinct and Hurstville Town Centre already contain a significant range of development
- this range includes both the type and scale of development and buildings of up to 60m in height
- Hurstville Town Centre is the location most appropriate for a continuing intensification of urban form within the Precinct
- Hurstville Town Centre is the location most likely to continue to experience an increase in height
- this height is likely to be up to 65m the height of the future development on the council owned civic centre site opposite the subject site is likely to be up to 65m the subject site is located at the core of Hurstville Town Centre
- the subject site is well placed to accommodate redevelopment that would be of 'strategic and site-specific merit'
- the subject site is well placed to accommodate an uplift in height of some form above that currently permitted
- given the existing and anticipated context, a building height on the subject site of 60m has the capacity to fit within the existing and anticipated urban context of MacMahon Street

proposed location of new park under former DCP. marked as 'deferred matter' on current LEP



# **HEIGHT CONTEXT B**